Madison AVIII AVIIII Tuesday, December 5, 2017 10:00 am Earlham Community Center 150 E 1st Street Earlham, IA 50072 PEOPLES COMPANY Eric Lonnevik: 515.473.0278 Steve Bruere: 515.240.7500 Eric@PeoplesCompany.com Steve@PeoplesCompany.com

Madison January County La Marian La

December 5, 2017 10:00 AM

Earlham Community Center 150 E 1st Street Earlham, IA 50072

Offering 226.12 acres m/l of highly productive Madison County farmland to be sold as four separate tracts via public auction.

Tract 1 consists of 80 acres m/l including approximately 73.4 tillable acres carrying an 87.6 CSR2. Primary soil types include Macksburg, Winterset, and Sharpsburg with more than 89% of the tillable soils holding a CSR2 greater than 83. Tract 1 is located on the north side of the intersection of 170th Street and Green Lane in Sections 6 and 7 of Douglas Township. **Taxes:** \$1,974

Farm Program Information Farm is currently enrolled in ARC-CO. Wetland Determination has been completed and the farm does not contain a wetland. Corn: 29.45 Base Ac, PLC Yield 138 Beans: 29.45 Base Ac, PLC Yield 44

Tract 2 consists of 70.81 acres m/l including approximately 42.7 tillable acres carrying a 79 CSR2 with more than 95% of the tillable soils holding a CSR2 of 78 or higher. Situated on a dead-end road, this secluded tract offers great potential building sites and abundant recreational opportunities with ample wildlife. Balance of the tract consists of an additional 15.5 acres m/l of mature timber along with great access along the North River, which boasts nearly 1/2 mile of frontage along the tract's west side. Tract 2 is located along the west side of Green Lane in Section 18 of Douglas Township. **Taxes:** \$1,250

Farm Program Information Tract 2 and Tract 3 are currently registered with the Madison County Farm Service Agency as one tract. Farm Program Information can be found in Tract 4 details.

Tract 3 consists of 75.31 acres m/l including approximately 47.5 tillable acres carrying an 81.4 CSR2 with more than 97% of the tillable soils holding a CSR2 of 78 or higher. Tract 3 is located directly east of Tract 2 on the deadend Green Lane. This tract also offers seclusion, potential building sites, and recreation with approximately 11 acres of timber, two ponds, pasture, and access to North River in the southeast corner. Tract 3 is located along the east side of Green Lane in Section 18 of Douglas Township. **Taxes:** \$1,474

Farm Program Information Tract 2 and Tract 3 are currently registered with the Madison County Farm Service Agency as one tract. Farm Program Information can be found in Tract 4 details.

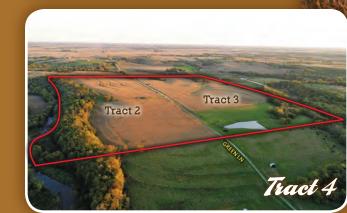
Trace 4 is a combination of Tracet 2 and Tracet 3. This tracet consists of 146.12 acres m/l including approximately 90.2 tillable acres carrying an 80.3 CSR2, several potential building sites, and incredible recreational opportunities throughout. Taxes: \$2,724

Farm Program Information Farm is currently enrolled in ARC-CO. Wetland Determination has been completed and the farm does not contain a wetland. Corn: 41.15 Base Ac, PLC Yield 138 Beans: 41.15 Base Ac, PLC Yield 44










Acres of each tract are subject to change based on survey. Seller and its representatives reserve the right to change the acre figures during the marketing process. Upon completion of survey, Peoples Company will publish final acre figures on the website and additional marketing material. All of the Farm Program Information is subject to change when the farms are reconstituted by the Madison County Farm Service Agency. Please contact agent for further details and any updates.



Listing #14020 PeoplesCompany.com











Madison A VIII A VIIII

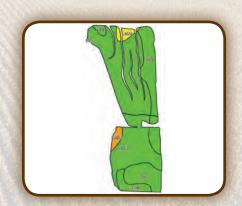
Tract 1 Tillable Soils

			CSB2			
Soil Description	Acres	of Field	Legend	CSR2	CSR	
Macksburg silty clay loam	31.97	43.5%		93	95	
Winterset silty clay loam	17.39	23.7%		83	87	
Sharpsburg silty clay loam	14.68	20.0%		90	87	
Sharpsburg silty clay loam	5.46	7.4%		80	67	
Macksburg silty clay loam	1.86	2.5%		88	90	
Clearfield silty clay loam	1.07	1.5%	- 100	75	50	
Lamoni clay loam	0.98	1.3%	/////	10	15	
	Weighted Average			87.6	87.6	
	Macksburg silty clay loam Winterset silty clay loam Sharpsburg silty clay loam Sharpsburg silty clay loam Macksburg silty clay loam Clearfield silty clay loam	Macksburg silty clay loam 31.97 Winterset silty clay loam 17.39 Sharpsburg silty clay loam 14.68 Sharpsburg silty clay loam 5.46 Macksburg silty clay loam 1.86 Clearfield silty clay loam 1.07 Lamoni clay loam 0.98	Macksburg silty clay loam 31.97 43.5% Winterset silty clay loam 17.39 23.7% Sharpsburg silty clay loam 14.68 20.0% Sharpsburg silty clay loam 5.46 7.4% Macksburg silty clay loam 1.86 2.5% Clearfield silty clay loam 1.07 1.5% Lamoni clay loam 0.98 1.3%	Soil Description Macksburg silty clay loam Winterset silty clay loam Sharpsburg silty clay loam Sharpsburg silty clay loam Sharpsburg silty clay loam Macksburg silty clay loam Sharpsburg silty clay loam Macksburg silty clay loam Clearfield silty clay loam Lamoni clay loam O.98 Acres of Field Legend Legend 1.07 1.5% 1.3%	Soil DescriptionAcresof FieldLegendCSR2Macksburg silty clay loam31.9743.5%93Winterset silty clay loam17.3923.7%83Sharpsburg silty clay loam14.6820.0%90Sharpsburg silty clay loam5.467.4%80Macksburg silty clay loam1.862.5%88Clearfield silty clay loam1.071.5%75Lamoni clay loam0.981.3%10	



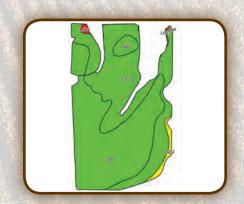
Tract 2 Tillable Soils

			Percent	CSR2			
Code	Soil Description	Acres	of Field	Legend	CSR2	CSR	
LaC2	Ladoga silt loam	26.67	62.5%		78	62	
LbB	Ladoga silt loam	7.26	17.0%		86	82	
Go	Givin silt loam	4.37	10.2%		83	84	
LaB	Ladoga silt loam	2.49	5.8%		86	82	
LaD2	Ladoga silt loam	1.00	2.3%		52	52	
CsD2	Clinton silt loam	0.91	2.1%		46	43	
		Weigh	Weighted Average		79	68.2	



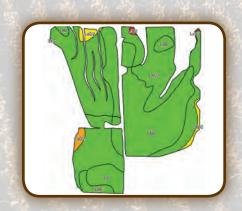
Tract 3 Tillable Soils

			Percent	CSR2		
Code	Soil Description	Acres	of Field	Legend	CSR2	CSR
LbB	Ladoga silt loam	24.36	51.3%		86	82
LaC2	Ladoga silt loam	20.69	43.6%		78	62
LaB	Ladoga silt loam	1.29	2.7%		86	82
LaD2	Ladoga silt loam	0.83	1.7%		52	52
LcD2	Lamoni clay loam	0.23	0.5%		10	15
LcD3	Lamoni clay loam	0.10	0.2%		5	5
		Weighted Average			81.4	72.3



Tract 4 Tillable Soils

Ituc	CODA					
Code	Soil Description	Acres	Percent of Field	CSR2 Legend	CSR2	CSR
LaC2	Ladoga silt loam	47.37	52.5%		78	62
LbB	Ladoga silt loam	31.61	35.0%		86	82
Go	Givin silt loam	4.37	4.8%		83	84
LaB	Ladoga silt loam	3.78	4.2%		86	82
LaD2	Ladoga silt loam	1.83	2.0%		52	52
CsD2	Clinton silt loam	0.91	1.0%		46	43
LcD2	Lamoni clay loam	0.23	0.3%		10	15
LcD3	Lamoni clay loam	0.10	0.1%		5	5
		Weigh	Weighted Average			70.3





Auction Terms & Conditions

Closing: Closing will take place on or before January 12, 2018. The balance of the purchase price will be payable at closing in the form of cash, guaranteed check, or wire transfer.

Possession: Possession will be granted at closing, subject to tenant's rights. The current lease has been terminated and the farm will be open for the 2018 season.

Earnest Payment: A 10% earnest money payment is required on the day of the auction. The earnest money payment may be paid in the form of cash or check. All funds will be held in Peoples Company Trust Account.

Contract & Title: Immediately upon conclusion of the auction, the high bidder will enter into a real estate sales contract and deposit with Peoples Company the required earnest payment. The Seller will provide a current abstract at their expense. Sale is not contingent upon Buyer financing.

Minerals: All mineral rights will be conveyed to Buyer.

Bidder Registration: All prospective bidders must register with Peoples Company and receive a bidder number in order to bid at the auction.

Other: This sale is subject to all easements, covenants, leases, and restrictions of record. All property is sold on an "As is – Where is" basis with no warranties, expressed or implied, made by the Auctioneer, Peoples Company, or Seller. All bids will be on a per acre basis. Peoples Company and its representatives are agents of the Seller. Winning bidder acknowledges that they are representing themselves in completing the auction sales transaction. Any announcements made auction day by the Auctioneer or Listing Agents will take precedence over all previous marketing material or oral statements. Bidding increments are at the sole discretion of the Auctioneer. No absentee or phone bids will be accepted at the auction without prior approval of the Auctioneer. All decisions of the Auctioneer are final.

Disclaimer: All field boundaries are presumed to be accurate according to the best available information and knowledge of the Seller and Peoples Company. Overall tract acres, tillable acres, etc. may vary from figures stated within the marketing material. Buyer should perform his/her own investigation of the property prior to bidding at the auction. The brief legal descriptions in the marketing material should not be used in legal documents. Full legal descriptions will be taken from abstract.