

LAND AUCTION

#16454

39.72 SURVEYED ACRES

ULRICH FAMILY PARTNERSHIP, PALO ALTO COUNTY, IOWA

ONLINE BIDDING UNTIL 3:00 P.M., WEDNESDAY, NOV. 2, 2022

LIVE ONLINE - ONLY AUCTION



DOUGLAS R. YEGGE

C: 563.320.9900 O: 563.659.8185 Doug@PeoplesCompany.com

ALAN MCNEIL

C: 563-321-1125 O: 563-659-8185 Alan@PeoplesCompany.com

PeoplesCompany.com 563.659.8185 700 6th Ave DeWitt, Iowa 52742

www.Yeggemcneilland.co



LAND AUCTION

LEGAL DESCRIPTION:

The Southeast 1/4 of the Southwest 1/4, Section 12, Township 94 North, Range 32 West., Palo Alto Co., IA.

COMMENTS:

Palo Alto County, Iowa, ONLINE ONLY Farmland Auction -Bidding online will be live until Wednesday, November, 2nd 2022 at 3:00 PM! Peoples Company is pleased to be representing the sale of 39.72 surveyed acres, west of West Bend, lowa. The property consists of approximately 39 FSA cropland acres, carrying a CSR2 of 86.4. Primary soil types include the productive Canisteo clay loam, Nicollet clay loam, and Webster clay loam. Located in a strong farming community, this farm would make for a great add-on unit to an existing farm operation or investment-grade quality land purchase. All bidding must be done online or through Peoples Company's bidding app. Bidding will be LIVE until Wednesday, November 2nd, 2022 at 3:00 PM Central Time Zone (CST).

This farm is located along 470th St., West Bend, IA, and is situated in Section 12 of Ellington Township. This farm is located along 470th St., West Bend, IA, and is situated in Section 12 of Ellington Township.

LEASE/FSA INFORMATION:

Open for the 2023 crop year.

TO CONTACT LISTING AGENT:

Call: **Douglas R. Yegge** Cell: 563.320.9900 Office: 563.659.8185

Doug@PeoplesCompany.com

Call: **Alan McNeil** Cell: 563.321-1125 Office: 563.659.8185

Alan@PeoplesCompany.com

PeoplesCompany.com Yeggemcneilland.com Ulrich Family Partnership, 39.72 Surveyed Acres, Palo Alto County, Iowa

TOTAL ACRES:	39.72 Surveyed Acres
PRICE:	
Price Per Acre:	
Owner:	Ulrich Family Partnership
Operator:	
County & State:	Palo Alto
Location:	West of West Bend, IA
Possession Date:	At closing, subject to Tenants rights
Drainage Info:	
Average Productivity:	86.4 CSR2
Taxable Acres:	39
Net RE Taxes:	\$1,194
Taxes Payable In:	2021-2022
Topography:	Level

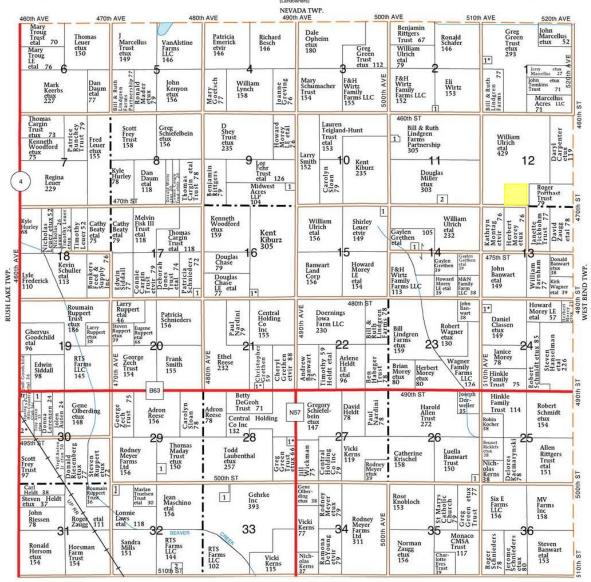
F.S.A. INFORMATION:

Farmland:	39.72
Crop Acres:	39 est.
CRP Acres:	
Wheat Base:	
Wheat Yield:	
Corn Base:	33.56 Est.
Corn Yield:	156
Soybean Base:	5.44 est.
Soybean Yield:	42

APPROXIMATE BREAKDOWN OF ACRES:

Total Acres:	39.72
Tillable Acres:	39 est.
CRP Acres:	
Farmstead:	
Roads:	.72
Waterways:	
Timber:	
Pasture:	

PeoplesCompany.com 563.659.8185 700 6th Ave DeWitt, Iowa 52742



POCAHONTAS CO.

ELLINGTON TOWNSHIP
SECTION 1
1. Montag, Alan etux 9
SECTION 2
1. Summit Farms LLC 6
SECTION 9

 Hawkeye Gold Farms LLP 7
 SECTION 11
 MTM Pork LLC 6
 Wasko, Kenn 9

2. Wasko, Kenn 9 SECTION 14 1. Grethen, Gaylen 6

© Farm & Home Publishers, Ltd.

SECTION 15 1. Wasko, Kenn 6 SECTION 16

1. Statford, Hichard etux SECTION 17 1. Schnieders, Colin 6 SECTION 21 1. Grethen, Christopher etal 6 SECTION 24

SECTION 24

1. Morey, David etux 7
SECTION 26

1. Wickman, Jason 5

SECTION 28
1. Clausen, Chadney etal 8

1. Clausell, Chaulley et SECTION 29 1. Ample Farms LLP 8 SECTION 30 1. Town of Mallard 9 2. Leuer, Edward etux 9

SECTION 32

1. Truelsen Trust, Marlan etal 5

2. Ample Farms LLP 7

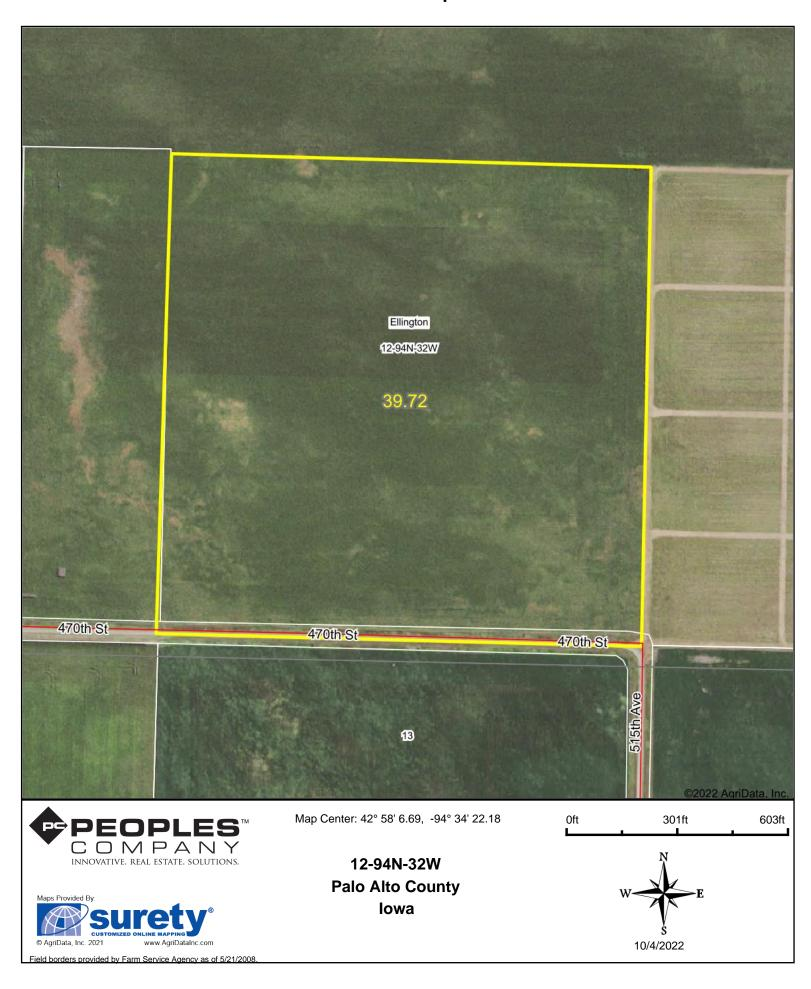
SECTION 33 1. Pin Oak Farms LLP 8

22

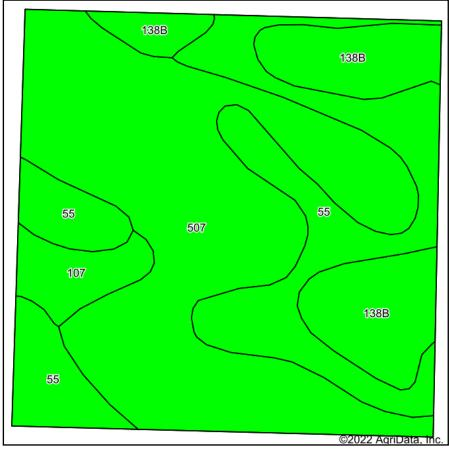
PALO ALTO CO., IA

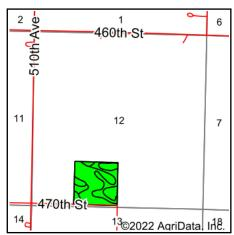


Aerial Map



Soils Map





State: lowa
County: Palo Alto
Location: 12-94N-32W
Township: Ellington
Acres: 39.72

Date: 10/4/2022







Soils data provided by USDA and NRCS.

Area S	Area Symbol: IA147, Soil Area Version: 28									
Code	Soil Description	Acres	Percent of field	CSR2 Legend	Non-Irr Class *c	*i Corn Bu	*i Alfalfa Tons	*i Soybeans Bu	CSR2**	*n NCCPI Overall
507	Canisteo clay loam, 0 to 2 percent slopes	19.88	50.1%		llw	224.0	4.7	65.0	84	81
55	Nicollet clay loam, 1 to 3 percent slopes	11.46	28.9%		lw	233.6	6.1	67.7	89	82
138B	Clarion loam, 2 to 6 percent slopes	6.61	16.6%		lle	225.6	6.3	65.4	89	84
107	Webster clay loam, 0 to 2 percent slopes	1.77	4.5%		llw	224.0	4.7	65.0	86	83
	Weighted Average			1.71	227	5.4	65.8	86.4	*n 81.9	

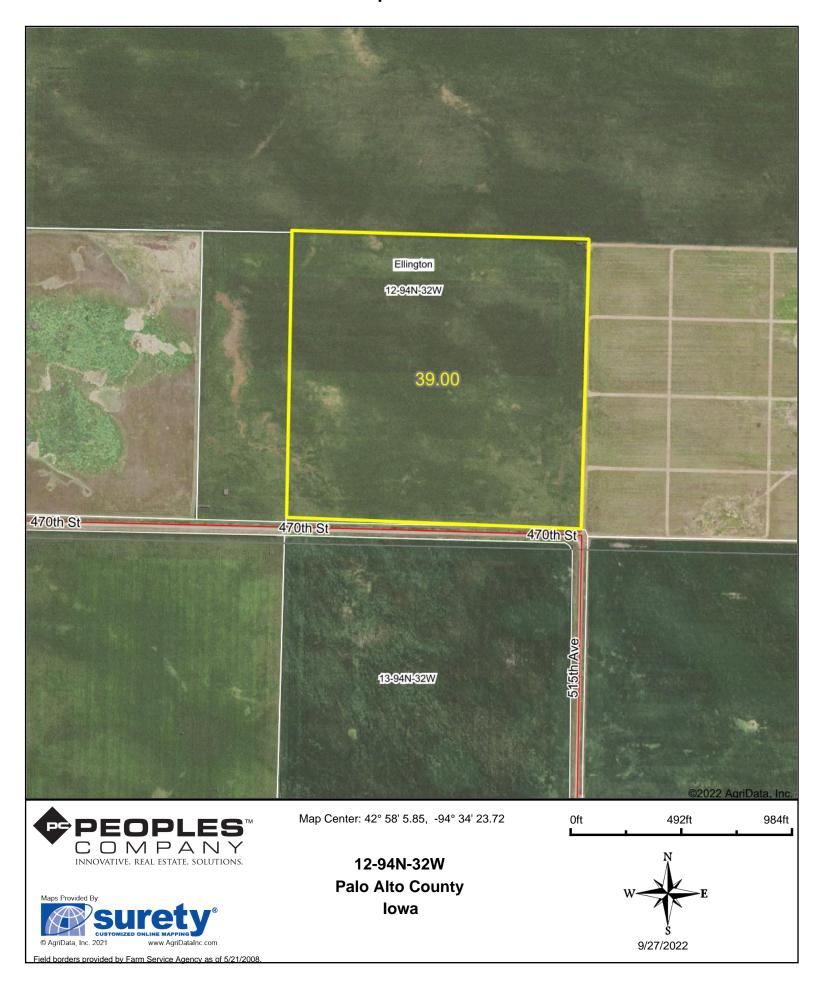
^{**}IA has updated the CSR values for each county to CSR2.

^{*}i Yield data provided by the ISPAID Database version 8.1.1 developed by IA State University.

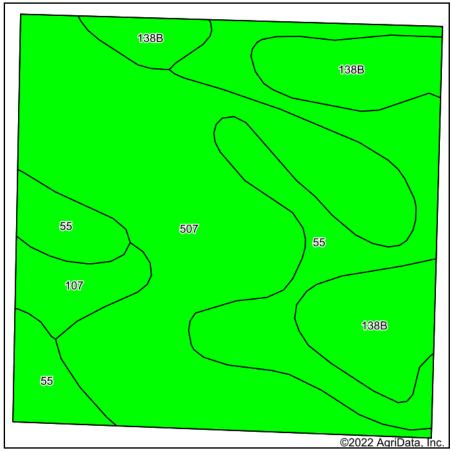
^{*}n: The aggregation method is "Weighted Average using all components"

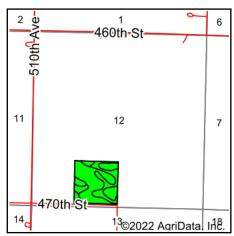
^{*}c: Using Capabilities Class Dominant Condition Aggregation Method Soils data provided by USDA and NRCS.

Aerial Map - Tillable Acres



Soils Map - Tillable Acres





State: lowa
County: Palo Alto
Location: 12-94N-32W
Township: Ellington

Acres: 39

Date: 9/27/2022







Soils data provided by USDA and NRCS.

Area S	Area Symbol: IA147, Soil Area Version: 28									
Code	Soil Description	Acres	Percent of field	CSR2 Legend	Non-Irr Class *c	*i Corn Bu	*i Alfalfa Tons	*i Soybeans Bu	CSR2**	*n NCCPI Overall
507	Canisteo clay loam, 0 to 2 percent slopes	19.02	48.8%		llw	224.0	4.7	65.0	84	81
55	Nicollet clay loam, 1 to 3 percent slopes	11.36	29.1%		lw	233.6	6.1	67.7	89	82
138B	Clarion loam, 2 to 6 percent slopes	6.88	17.6%		lle	225.6	6.3	65.4	89	84
107	Webster clay loam, 0 to 2 percent slopes	1.74	4.5%		llw	224.0	4.7	65.0	86	83
	Weighted Average			1.71	227.1	5.4	65.9	86.4	*n 81.9	

^{**}IA has updated the CSR values for each county to CSR2.

^{*}i Yield data provided by the ISPAID Database version 8.1.1 developed by IA State University.

^{*}n: The aggregation method is "Weighted Average using all components"

^{*}c: Using Capabilities Class Dominant Condition Aggregation Method Soils data provided by USDA and NRCS.

IOWA

PALO ALTO

Form: FSA-156EZ

United States Department of Agriculture Farm Service Agency

FARM: 6478

12:39 PM

Prepared: 9/6/22 Crop Year: 2022

Abbreviated 156 Farm Record

DCP Crop Data

Tract 1700 Continued ...

Crop Name	Base Acres	CCC-505 CRP Reduction Acres	PLC Yield
Corn			
Soybeans			

TOTAL

NOTES

Tract Number

3422

Description

SW4 SW4 12 94 32

FSA Physical Location

IOWA/PALO ALTO

ANSI Physical Location :

IOWA/PALO ALTO

BIA Unit Range Number:

HEL Status

NHEL: No agricultural commodity planted on undetermined fields

Wetland Status

Tract does not contain a wetland

WL Violations

None

Owners

WILLIAM F ULRICH, MARY HILTON, NANCY BUSSE, SANDRA HENDERSON, DAVID L ULRICH, DEBRA FALKENA, DARRYL ULRICH, BETTY BARBER, JUDITH - BARBER FAMILY REVOCABLE TRUST BARBER, STEPHEN J HALDER,

SUSAN K LAFFERTY, EDWARD - ED AND JANET LEUER FAMILY TRUST LEUER, CATHY HALDER

Other Producers

ULRICH FARMS

Recon ID

19-147-2015-32

Tract Land Data

Farm Land	Cropland	DCP Cropland	WBP	WRP	CRP	GRP	Sugarcane
37.64	37.64	37.64	0.00	0.00	25.80	0.00	0.00
State Conservation	Other Conservation	Effective DCP Cropland	Double Cropped	MPL	EWP	DCP Ag. Rel Activity	Broken From Native Sod
0.00	0.00	11.84	0.00	0.00	0.00	0.00	0.00

DCP Crop Data

Crop Name	Base Acres	CCC-505 CRP Reduction Acres	PLC Yield
Corn	9.80	0.00	156
Soybeans	2.04	25.78	42

TOTAL

11.84

25.78

NOTES

Tract Number

Description W2 NE4, S2 NW4, N2 SW4, NW4 SE4, NE4 SW4 12 94 32

FSA Physical Location IOWA/PALO ALTO ANSI Physical Location : **IOWA/PALO ALTO**

BIA Unit Range Number:

HEL Status NHEL: No agricultural commodity planted on undetermined fields

Wetland Status Tract contains a wetland or farmed wetland



Compliance Provisions

Palo Alto County, Iowa





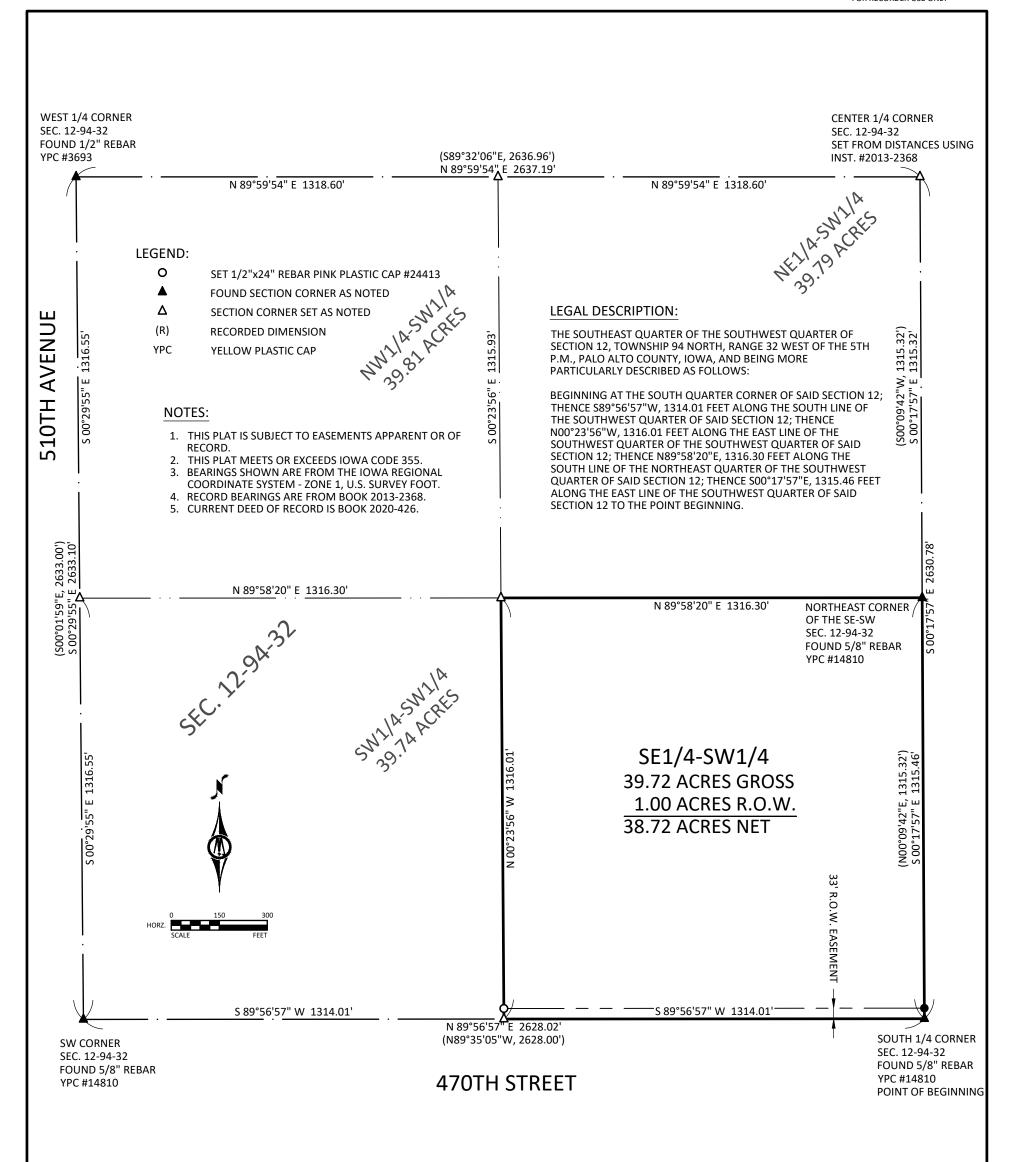
Tract Cropland Total: 313.09 acres


Farm **6478** Tract **5837**

United States Department of Agriculture (USDA) Farm Service Agency (FSA) maps are for FSA Program administration only. This map does not represent a legal survey or reflect actual ownership; rather it depicts the information provided directly from the producer and/or National Agricultural Imagery Program (NAIP) imagery. The producer accepts the data 'as is' and assumes all risks associated with its use. USDA-FSA assumes no responsibility for actual or consequential damage incurred as a result of any user's reliance on this data outside FSA Programs. Wetland identifiers do not represent the size, shape, or specific determination of the area. Refer to your original determination (CPA-026 and attached maps) for exact boundaries and determinations or contact USDA Natural Resources Conservation Service (NRCS).

INDEX LEGEND					
LOCATION	SE1/4-SW1/4 SECTION 12-94-32, PALO ALTO COUNTY, IA				
REQUESTOR:	ALAN MCNEIL				
PROPRIETOR:	WILLIAM ULRICH & ETAL.				
SURVEYOR:	LUKE D. AHRENS, P.L.S. #24413				
SURVEYOR COMPANY:	BOLTON & MENK, INC.				
RETURN TO:	LUKE D. AHRENS, BOLTON & MENK, INC. 1519 BALTIMORE DRIVE, AMES, IA 50010 (515)-233-6100				

FOR RECORDER USE ONLY





I hereby certify that this land surveying document was prepared by me and the related field work was performed by me or under my direct personal supervision and that I am a duly licensed Land Surveyor under the laws of the State of Iowa

LUKE D. AHRENS L.S.

REG. NO. MY LICENSE RENEWAL DATE IS 12/31/2023 PAGES OR SHEETS COVERED BY THIS SEAL:



THE SE1/4-SW1/4 OF SECTION 12-94-32, PALO ALTO COUNTY, IOWA



1519 BALTIMORE DRIVE AMES, IOWA 50010 (515) 233-6100

SHEET

1 OF 1