

LAND FOR SALE 17 ACRES M/L HOFFMANN, CLINTON COUNTY, IOWA

LISTING #16038



DOUGLAS R. YEGGE

C: 563-320-9900 O: 563-659-8185 Doug@PeoplesCompany.com

ALAN MCNEIL

C: 563-321-1125 O: 563-659-8185 Alan@PeoplesCompany.com

YEGGEMCNEILLAND.COM

Yeggemcneilland.com PeoplesCompany.com 563.659.8185

700 6th Ave DeWitt, Iowa 52742

© 2017 Peoples Company We obtained this information from sources we believe to be reliable. However, we have not verified its accuracy and make no guarantee, warranty or representation about it. It is submitted subject to the possibility of errors, omissions, change of price, rental or other conditions, prior sole, lease or financing, or withdrawal without notice. We include projections, opinions, assumptions or estimates for example only and they may not represent current or future performance of the property. You and your tax and legal advisors should conduct your own investigation of the property and transaction.



LEGAL DESCRIPTION: 17 Acres being Part of the South 1/2 of the Northwest 1/4 of Section 5, Township 82 North, Range 5 East, Center Township Clinton Co., Iowa. Exact legal to come from abstract.

COMMENTS & BUILDING INFORMATION:

Peoples Company is pleased to present this exceptional and affordable 17-acre m/l property in Clinton County, Iowa, just south of Goose Lake, Iowa. This location would serve as an ideal spot to build an executive-style home, with proximity to County Road Z36 pavement and Quad City Metro. This property features nearly everything an acreage buyer could want; open buildable acres, mature timber that offers seclusion and privacy, recreational value, and a creek running along the south side of the property. There are no covenants in place on this land, allowing you to build whatever you desire. The property is located within the Northeast Community School District. This property is located just over 2 miles south of Goose Lake, Iowa, in Section 5 of Center Township in Clinton County, Iowa.

LEASE/FSA INFORMATION:

TO CONTACT LISTING AGENT: Call: Douglas R. Yegge

Cell: 563.320.9900 Office: 563.659.8185 Doug@PeoplesCompany.com

Call: Alan McNeil Cell: 563.321-1125 Office: 563.659.8185 Alan@PeoplesCompany.com

Yeggemcneilland.com

LAND FOR SALE

Hoffmann, 17 Acres M/L, Clinton County, IA

TOTAL ACRES:	17
PRICE:	\$221,000
Price Per Acre:	\$13,000
Owner:	Hoffmann
Operator:	
County & State:	Clinton Co., IA
Location:	Goose Lake, IA
Possession Date:	As agreed
Drainage Info:	Natural
Average Productivity:	62.9
Taxable Acres:	15.5
Net RE Taxes:	\$572
Taxes Payable In:	2021-2022
Topography:	Level

F.S.A. INFORMATION:

Farmland:	15.05
Crop Acres:	15.05
Effective DCP Cropland	
CRP Acres:	
Corn Base:	9.3
Corn Yield:	121
Soybean Base:	.20
Soybean Yield:	70

APPROXIMATE BREAKDOWN OF ACRES:

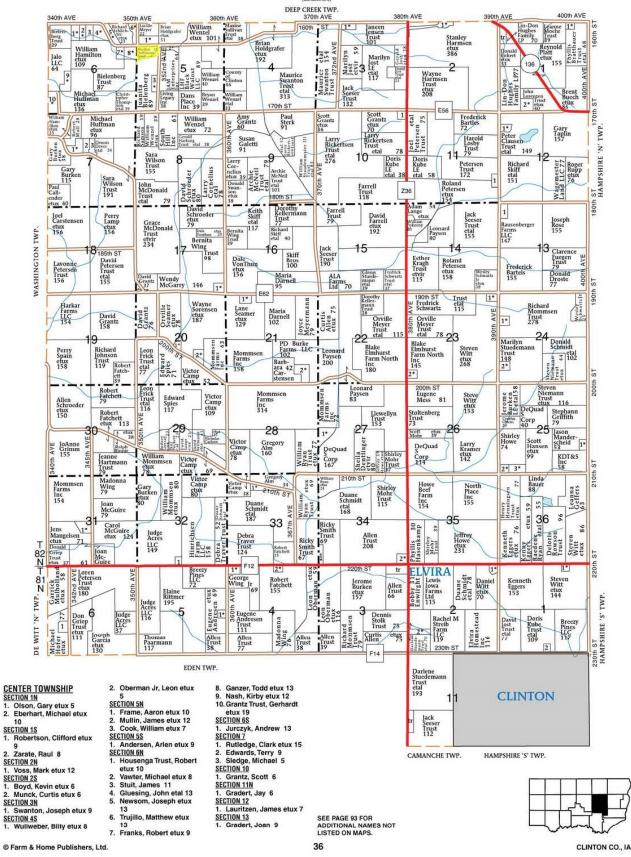
17
15.05
.5
1.45

Yeggemcneilland.com PeoplesCompany.com 563.659.8185

700 6th Ave DeWitt, Iowa 52742

© 2017 Peoples Company We obtained this information from sources we believe to be reliable. However, we have not verified its accuracy and make no guarantee, warranty or representation about it. It is submitted subject to the possibility of errors, omissions, change of price, rental or other conditions, prior sale, lease or financing, or withdrawal without notice. We include projections, opinions, assumptions or estimates for example only and they may not represent current or future performance of the property. You and your tax and legal advisors should conduct your own investigation of the property and transaction.

CENTER PLAT





Douglas R. Yegge 563-320-9900 Alan McNeil 563-321-1125 <u>www.yeggemcneilland.com</u>

Aerial Map - Total Acres







Field borders provided by Farm Service Agency as of 5/21/2008.

Map Center: 41° 56' 29.04, -90° 24' 36.58

5-82N-5E **Clinton County** lowa



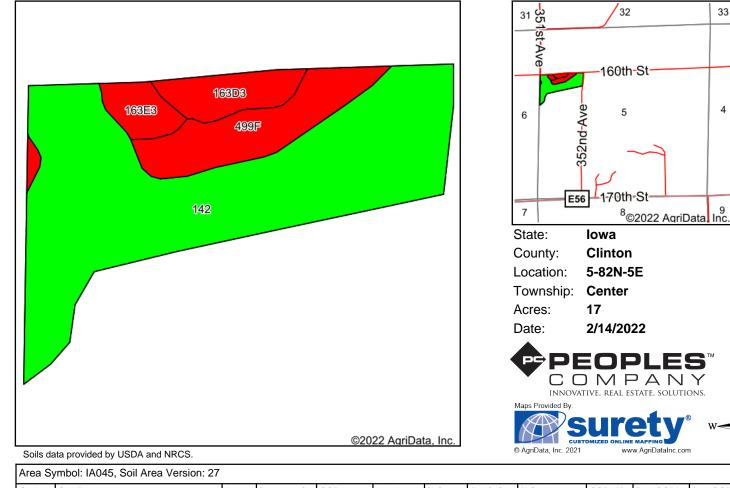
482ft



Soils Map - Total Acres

33

4



1,											
Code	Soil Description	Acres	Percent of field	CSR2 Legend	Non-Irr Class *c	*i Corn Bu	*i Alfalfa Tons	*i Soybeans Bu	CSR2**	*n NCCPI Corn	*n NCCPI Soybeans
142	Chaseburg silt loam, moderately well drained, 0 to 2 percent slopes	12.43	73.1%		llw	180.8	5.1	52.4	79	84	86
499F	Nordness silt loam, 14 to 25 percent slopes	2.49	14.6%		VIIs	88	2.5	25.5	5	43	27
163D3	Fayette silty clay loam, 9 to 14 percent slopes, severely eroded	1.20	7.1%		IVe	153.6	4.3	44.5	40	74	54
163E3	Fayette silty clay loam, 14 to 18 percent slopes, severely eroded	0.88	5.2%		Vle	129.6	3.6	37.6	29	71	51
			Weight	ed Average	3.08	162.6	4.6	47.1	62.8	*n 76.6	*n 73.3

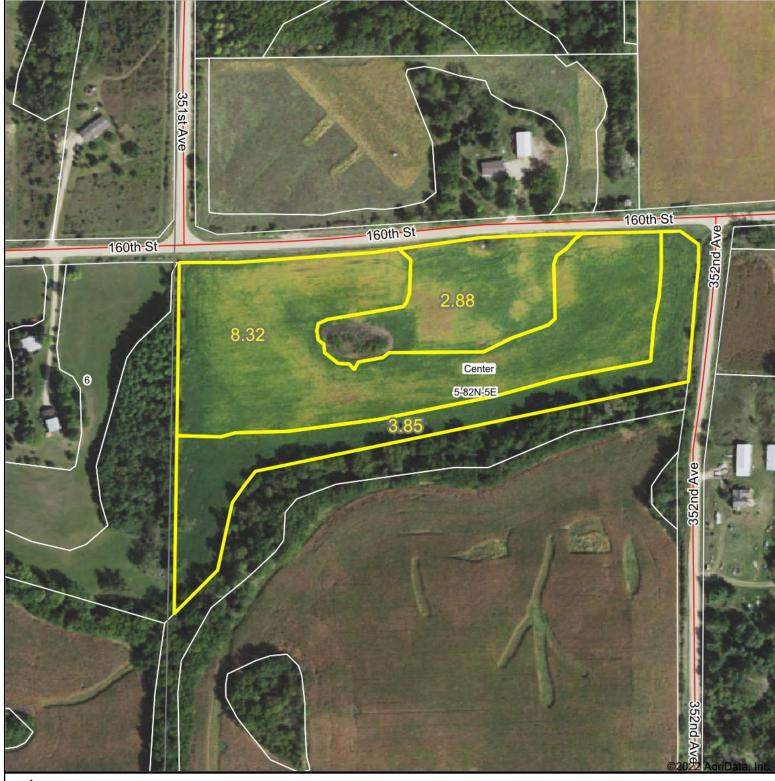
**IA has updated the CSR values for each county to CSR2.

*i Yield data provided by the ISPAID Database version 8.1.1 developed by IA State University. *n: The aggregation method is "Weighted Average using all components"

*c: Using Capabilities Class Dominant Condition Aggregation Method

Soils data provided by USDA and NRCS.

Aerial Map - Tillable Acres



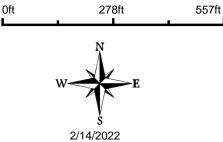




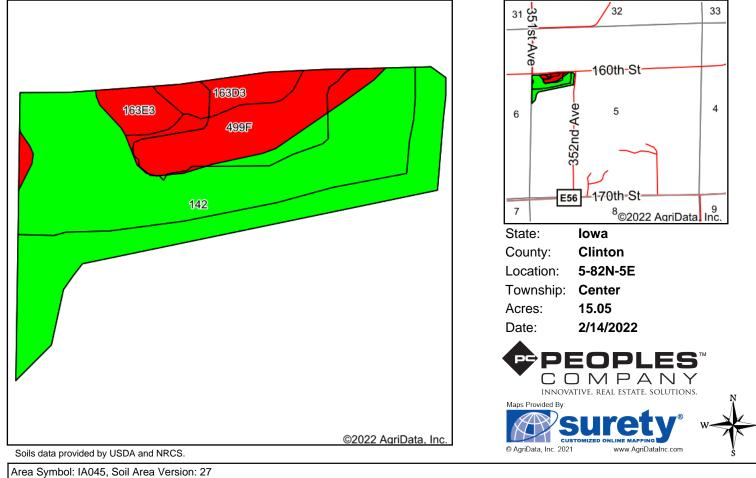
Field borders provided by Farm Service Agency as of 5/21/2008.

Map Center: 41° 56' 29.1, -90° 24' 38.3

5-82N-5E Clinton County Iowa



Soils Map - Tillable Acres



	111001. 1A043, 3011 Alea Version. 21										
Code	Soil Description	Acres		CSR2 Legend	Non-Irr Class *c	*i Corn Bu	*i Alfalfa Tons	*i Soybeans Bu	CSR2**	*n NCCPI Corn	*n NCCPI Soybeans
142	Chaseburg silt loam, moderately well drained, 0 to 2 percent slopes	11.08	73.6%		llw	180.8	5.1	52.4	79	84	86
499F	Nordness silt loam, 14 to 25 percent slopes	2.35	15.6%		VIIs	88	2.5	25.5	5	43	27
163D3	Fayette silty clay loam, 9 to 14 percent slopes, severely eroded	0.88	5.8%		IVe	153.6	4.3	44.5	40	74	54
163E3	Fayette silty clay loam, 14 to 18 percent slopes, severely eroded	0.74	4.9%		Vle	129.6	3.6	37.6	29	71	51
			Weighte	ed Average	3.09	162.2	4.6	47	62.7	*n 76.4	*n 73.2

**IA has updated the CSR values for each county to CSR2.

*i Yield data provided by the ISPAID Database version 8.1.1 developed by IA State University. *n: The aggregation method is "Weighted Average using all components"

*c: Using Capabilities Class Dominant Condition Aggregation Method

Soils data provided by USDA and NRCS.





Wegland Determination Identifiers



- Iowa Roads Tract Boundary -

Limited Restrictions \vee

Exempt from Conservation

Compliance Provisions

United States Department of Agriculture (USDA) Farm Service Agency (FSA) maps are for FSA Program administration only. This map does not represent a legal survey or reflect actual ownership; rather it depicts the information provided directly from the producer and/or National Agricultural Imagery Program (NAIP) imagery. The producer accepts the data 'as is' and assumes all risks associated with its use. USDA-FSA assumes no responsibility for actual or consequential damage incurred as a result of any user's reliance on this data outside FSA boundaries and determinations or contact USDA Natural Resources Conservation Service (NRCS).

Tract Cropland Total: 15.05 acres

2021 Program Year Map Created March 22, 2021

Farm 735

Tract 2101

IOWA CLINTON

Form: FSA-156EZ

See Page 2 for non-discriminatory Statements.



United States Department of Agriculture Farm Service Agency

Prepared : 2/10/22 2:44 PM Crop Year : 2022

Abbreviated 156 Farm Record

Operator Name	:	KEVIN M HOFFMANN
Farms Associated with Operator	:	19-045-735, 19-045-3404, 19-045-7386, 19-045-7387, 19-045-8105
CRP Contract Number(s)	:	None
Recon ID	:	None
Transferred From	:	None
ARCPLC G/I/F Eligibility	:	Eligible

				Farm Land	Data				
Farmland	Cropland	DCP Cropland	WBP	WRP	CRP	GRP	Sugarcane	Farm Status	Number Of Tracts
15.05	15.05	15.05	0.00	0.00	0.00	0.00	0.00	Active	1
State Conservation	Other Conservation	Effective DCP Cropland	Double	Cropped	MPL	Acre Election	EWP	DCP Ag.Rel. Activity	Broken From Native Sod
0.00	0.00	15.05	0.	00	0.00		0.00	0.00	0.00

	Crop Election Choice	
ARC Individual	ARC County	Price Loss Coverage
None	OATS, CORN	None

		DCP Crop Data		
Crop Name	Base Acres	CCC-505 CRP Reduction Acres	PLC Yield	HIP
Oats	0.20	0.00	70	
Corn	9.30	0.00	121	
TOTAL	9.50	0.00		

NOTES

Tract Number	:	2101
Description	:	M-5 NW1/4 OF 5
FSA Physical Location	:	IOWA/CLINTON
ANSI Physical Location	:	IOWA/CLINTON
BIA Unit Range Number	:	
HEL Status	:	HEL field on tract.Conservation system being actively applied
Wetland Status	:	Tract does not contain a wetland
WL Violations	:	None
Owners	:	GERALD R HOFFMANN ESTATE
Other Producers	:	None
Recon ID	:	None

			Tract Land Da	ata			
Farm Land	Cropland	DCP Cropland	WBP	WRP	CRP	GRP	Sugarcane
15.05	15.05	15.05	0.00	0.00	0.00	0.00	0.00
State Conservation	Other Conservation	Effective DCP Cropland	Double Cropped	MPL	EWP	DCP Ag. Rel Activity	Broken From Native Sod
0.00	0.00	15.05	0.00	0.00	0.00	0.00	0.00

DCP Crop Data						
Crop Name	Base Acres	CCC-505 CRP Reduction Acres	PLC Yield			

Form: FSA-156EZ

USDA

United States Department of Agriculture Farm Service Agency

FARM: 735

Prepared : 2/10/22 2:44 PM Crop Year : 2022

Abbreviated 156 Farm Record

 Oats
 0.20
 0.00
 70

 Corn
 9.30
 0.00
 121

 TOTAL
 9.50
 0.00

In accordance with Federal civil rights law and U.S. Department of Agriculture (USDA) civil rights regulations and policies, the USDA, its Agencies, offices, and employees, and institutions participating in or administering USDA programs are prohibited from discriminating based on race, color, national origin, religion, sex, gender identity (including gender expression), sexual orientation, disability, age, marital status, family/parental status, income derived from a public assistance program, political beliefs, or reprisal or retaliation for prior civil rights activity, in any program or activity conducted or funded by USDA (not all bases apply to all programs). Remedies and complaint filing deadlines vary by program or incident.

Persons with disabilities who require alternative means of communication for program information (e.g., Braille, large print, audiotape, American Sign Language, etc.) should contact the responsible Agency or USDA's TARGET Center at (202) 720-2600 (voice and TTY) or contact USDA through the Federal Relay Service at (800) 877-8339. Additionally, program information may be made available in languages other than English.

To file a program discrimination complaint, complete the USDA Program Discrimination Complaint Form, AD-3027, found online at http://www.ascr.usda.gov/complaint_filing_cust.html and at any USDA office or write a letter addressed to USDA and provide in the letter all of the information requested in the form. To request a copy of the complaint form, call (866) 632-9992. Submit your completed form or letter to USDA by: (1) mail: U.S. Department of Agriculture Office of the Assistant Secretary for Civil Rights 1400 Independence Avenue, SW Washington, D.C. 20250-9410; (2) fax: (202) 690-7442; or (3) e-mail: program.intake@usda.gov.







