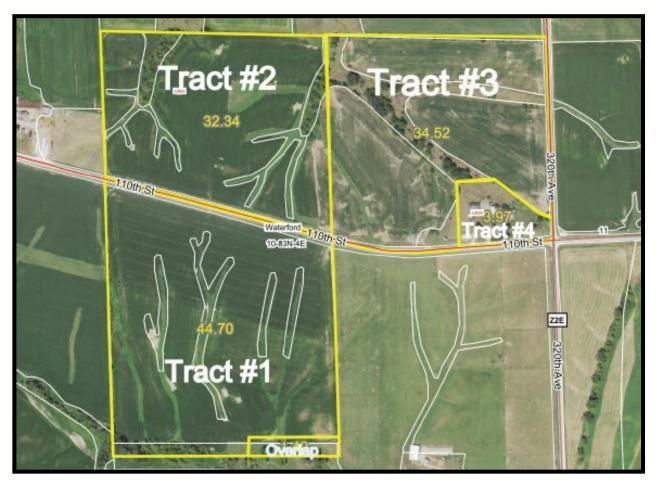


IDENTION IDENTIFY END AUCTION IDENTIFY END AUCTION IDENTIFY END AUCTION IDENTIFY END AUCTOR IDENTIFY END AUCTOR IDENTIFY END AUCTOR IDENTI

#15541

169 OBRIAN ST., GOOSE LAKE, IA



AGENT NAME

C: 000.000.0000 O: 515.222.1347 Agent@PeoplesCompany.com

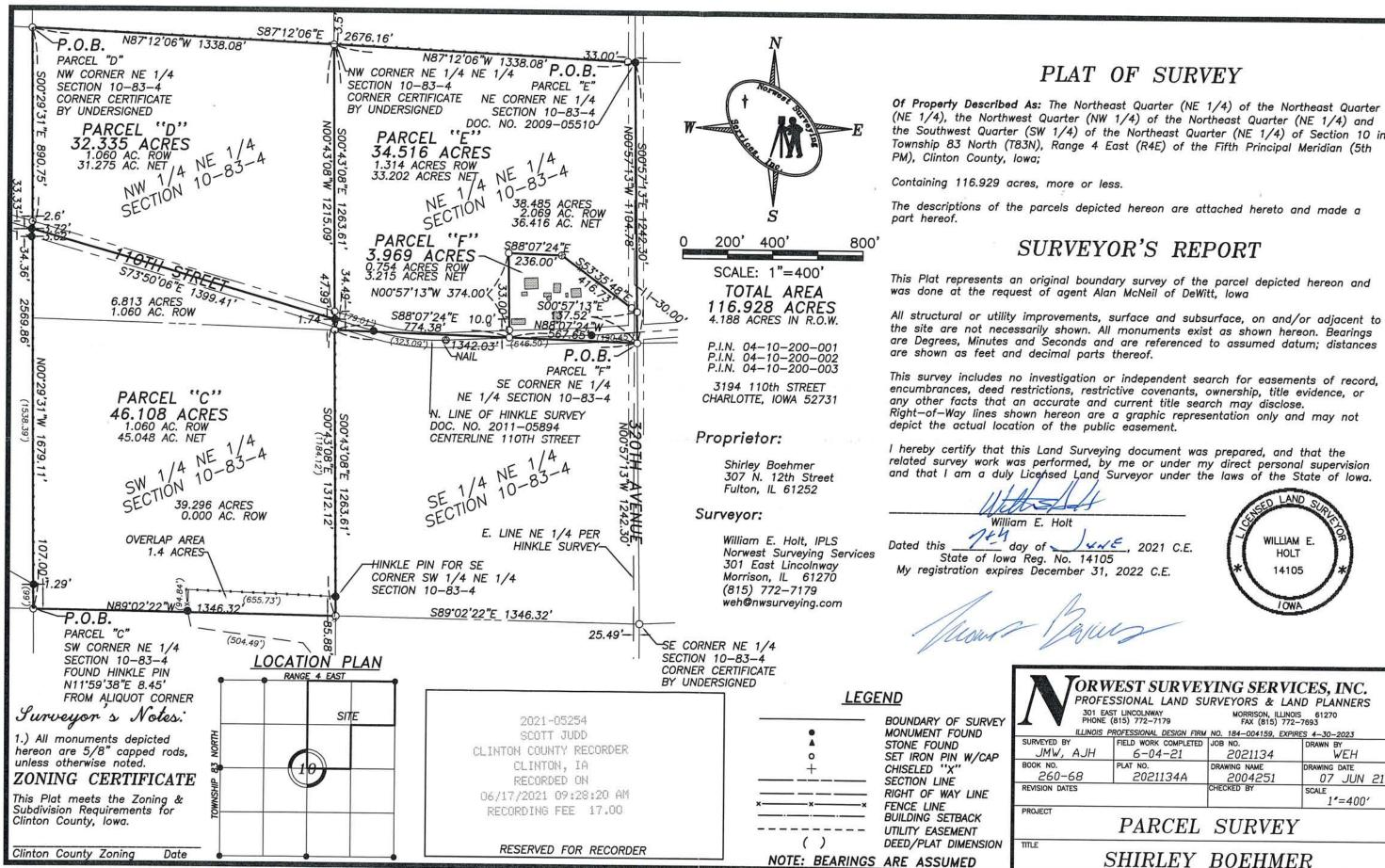
AGENT NAME C: 000.000.0000 O: 515.222.1347 Agent@PeoplesCompany.com

ROBERT J. MCGEE, SELLER'S COUNCIL

PeoplesCompany.com 563.659.8185 700 6th Ave DeWitt, Iowa 52742

www.Yeggemcneilland.co

© 2017 Peoples Company We obtained this information from sources we believe to be reliable. However, we have not verified its accuracy and make no guarantee, warranty or representation about it. It is submitted subject to the possibility of errors, omissions, change of price, rental or other conditions, prior sale, lease or financing, or withdrawal without notice. We include projections, opinions, assumptions or estimates for example only and they may not represent current or future performance of the property. You and your tax and legal advisors should conduct your own investigation of the property and transaction.



PLAT OF SURVEY

(NE 1/4), the Northwest Quarter (NW 1/4) of the Northeast Quarter (NE 1/4) and the Southwest Quarter (SW 1/4) of the Northeast Quarter (NE 1/4) of Section 10 in

SURVEYOR'S REPORT



PROFE	VEST SURVE ESSIONAL LAND SU AST LINCOLNWAY (815) 772-7179	JRVEYORS & L MORRISON, ILLIN FAX (815) 7	AND PLANNERS
ILLINOIS	PROFESSIONAL DESIGN FIRM		
AJH	FIELD WORK COMPLETED	JOB NO. 2021134	DRAWN BY WEH
68	PLAT NO. 2021134A	drawing name 2004251	DRAWING DATE 07 JUN 21
ES		CHECKED BY	SCALE 1"=400'
	PARCEL	SURVE	Y
	SHIRLEY	BOEHM	ER

BOUNDARY DESCRIPTIONS SHIRLEY BOEHMER PARCELS

PROJECT NO. 2021134A

PARCEL "C"

Part of the West Half (W 1/2) of the Northeast Quarter (NE 1/4) of Section 10 in Township 83 North (T83N), Range 4 East (R4E) of the Fifth Principal Meridian (5th PM), Clinton County, Iowa, bounded and described as follows, to wit;

Beginning at the Southwest corner of said Northeast Quarter (NE 1/4) of Section 10; thence North 00 Degrees 29 Minutes 31 Seconds West, along the West line thereof, a distance of 1,679.11 feet to the Centerline of 110th Street; thence South 73 Degrees 50 Minutes 06 Seconds East, along said Centerline, a distance of 1,399.41 feet to the East line of said West Half (W 1/2) of the Northeast Quarter (NE 1/4) of Section 10; thence South 00 Degrees 43 Minutes 08 Seconds East, along said East line, a distance of 1,312.12 feet to the Southeast corner thereof; thence North 89 Degrees 02 Minutes 22 Seconds West, along the South line of said Northeast Quarter (NE 1/4) of Section 10, a distance of 1,346.32 feet to the Point of Beginning;

Containing 46.108 acres, more or less

PARCEL "D"

Part of the West Half (W 1/2) of the Northeast Quarter (NE 1/4) of Section 10 in Township 83 North (T83N), Range 4 East (R4E) of the Fifth Principal Meridian (5th PM), Clinton County, Iowa, bounded and described as follows, to wit;

Beginning at the Northwest corner of said Northeast Quarter (NE 1/4) of Section 10; thence South 00 Degrees 29 Minutes 31 Seconds East, along the West line thereof, a distance of 890.75 feet to the Centerline of 110th Street; thence South 73 Degrees 50 Minutes 06 Seconds East, along said Centerline, a distance of 1,399.41 feet to the East line of said West Half (W 1/2) of the Northeast Quarter (NE 1/4) of Section 10; thence North 00 Degrees 43 Minutes 08 Seconds West, along said East line, a distance of 1,215.09 feet to the North line of said Northeast Quarter (NE 1/4) of Section 10; thence North 87 Degrees 12 Minutes 06 Seconds West, along said Northeast Quarter (NE 1/3) Seconds West, along said North 87 Degrees 12 Minutes 06 Seconds West, along said North line, a distance of 1,338.08 feet to the Point of Beginning;

Containing 32.335 acres, more or less.

PARCEL "E"

Part of the Northeast Quarter (NE 1/4) of the Northeast Quarter (NE 1/4) of Section 10 in Township 83 North (T83N), Range 4 East (R4E) of the Fifth Principal Meridian (5th PM), Clinton County, Iowa, bounded and described as follows, to wit;

Beginning at the Northeast corner of said Northeast Quarter (NE 1/4) of Section 10; thence North 87 Degrees 12 Minutes 06 Seconds West, along the North line thereof, a distance of 1,338.08 feet to the West line of said Northeast Quarter (NE 1/4) of the Northeast Quarter (NE 1/4) of Section 10; thence South 00 Degrees 43 Minutes 08 Seconds East, along said West line, a distance of 1,263.61 feet to the South line of said Northeast Quarter (NE 1/4) of the Northeast Quarter (NE 1/4) of Section 10; thence South 88 Degrees 07 Minutes 24 Seconds East, along said South line, a distance of 774.38 feet; thence North 00 Degrees 57 Minutes 13 Seconds West, a distance of 374.00 feet; thence South 88 Degrees 07 Minutes 24 Seconds East, a distance of 236.00

feet; thence South 53 Degrees 35 Minutes 48 Seconds East, a distance of 416.73 feet to the East line of said Northeast Quarter (NE 1/4) of the Northeast Quarter (NE 1/4) of Section 10; thence North 00 Degrees 57 Minutes 13 Seconds West, along said East line, a distance of 1,104.78 feet to the Point of Beginning;

Containing 34.516 acres, more or less.

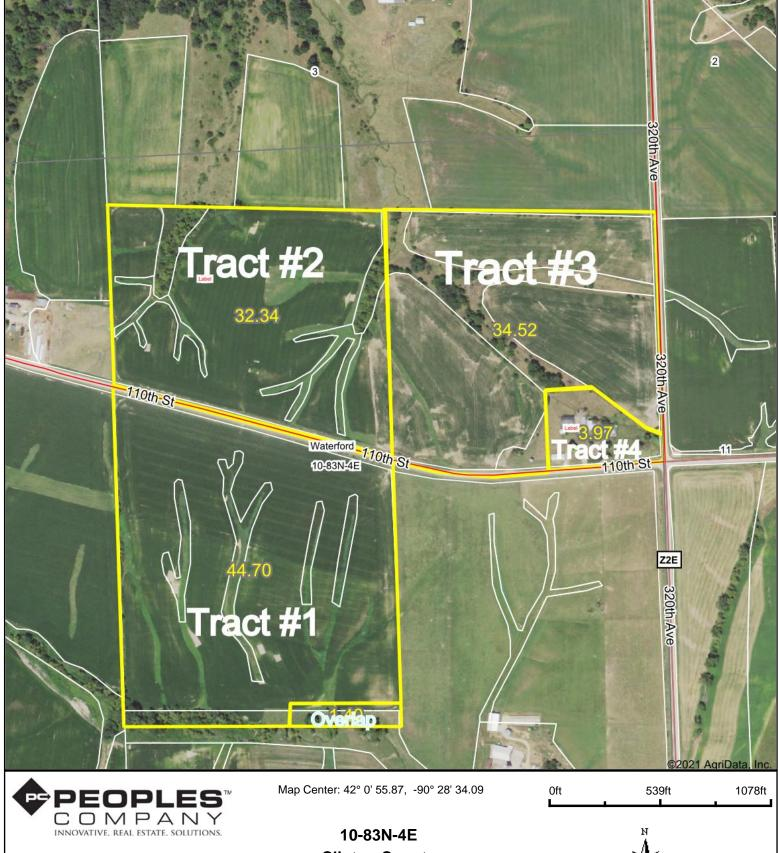
PARCEL "F"

Part of the Northeast Quarter (NE 1/4) of the Northeast Quarter (NE 1/4) of Section 10 in Township 83 North (T83N), Range 4 East (R4E) of the Fifth Principal Meridian (5th PM), Clinton County, Iowa, bounded and described as follows, to wit;

Beginning at the Southeast corner of said Northeast Quarter (NE 1/4) of the Northeast Quarter (NE 1/4) of Section 10; thence North 88 Degrees 07 Minutes 24 Seconds West, along the South line thereof, a distance of 567.65 feet; thence North 00 Degrees 57 Minutes 13 Seconds West, a distance of 374.00 feet; thence South 88 Degrees 07 Minutes 24 Seconds East, a distance of 236.00 feet; thence South 53 Degrees 35 Minutes 48 Seconds East, a distance of 416.73 feet to the East line of said Northeast Quarter (NE 1/4) of the Northeast Quarter (NE 1/4) of Section 10; thence South 00 Degrees 57 Minutes 13 Seconds East, along said East line, a distance of 137.52 feet to the Point of Beginning;

Containing 3.969 acres, more or less.

Aerial Map



Maps Provided By: Support Sup 10-83N-4E Clinton County Iowa



Field borders provided by Farm Service Agency as of 5/21/2008.



Tract 1



LEGAL DESCRIPTION:

43 acres in Section 10, Waterford Township, Clinton Co., Ia. Exact legal description to come form survey.

COMMENTS & BUILDING INFORMATION:

Tract 1: consists of 46.108 surveyed acres with approximately 38.67 Cropland acres carrying a CSR2 rating of 54.2. The primary soil types include Fayette & Lindley Silt Loams. The farm is located just North of Charlotte along 110th Street in Section 10 of Waterford Township, Clinton County, lowa. Not often does a farm of this caliber and magnitude come to the open market.

LEASE/FSA INFORMATION:

Farm Lease: The farm is leased for the remainder of the 2021 cropping season and will be open for 2022. Buyer to receive rent pro-ration.

SALE METHOD:

Tracts 1, 2 and 3 will be sold via the choice method on a per-acre basis. After tracts 1 through 3 are sold, tract 4 will be sold as a lump sum. Tracts will not be offered in their entirety at the conclusion of the auction.

TO CONTACT LISTING AGENT:

Call: Douglas R. Yegge Cell: 563.320.9900 Office: 563.659.8185 Doug@PeoplesCompany.com

Call: Alan McNeil Cell: 563.321.1125 Office: 563.659.8185 Alan@PeoplesCompany.com

Yeggemcneilland.com PeoplesCompany.com

TRACT #1

Tract 1 - Shirley E. Boehmer Estate - 46.108 Acres, Clinton County, IA

TOTAL SURVEYED ACRES:	46.108
TERMS:	10% earnest money day of the auction.
	Closing on or about Monday, Aug. 13, 2021
Price Per Acre:	
Owner:	Shirley E. Boehmer Estate
Operator:	Petersen
County & State:	Clinton Co., IA
Location:	3.5 miles North of Charlotte, IA
Possession Date:	At closing
Drainage Info:	Natural
Average Productivity:	54.2 CSR2
Taxable Acres:	43 est.
Net RE Taxes:	\$1,290 est.
Taxes Payable In:	2020-2021
Topography:	Level

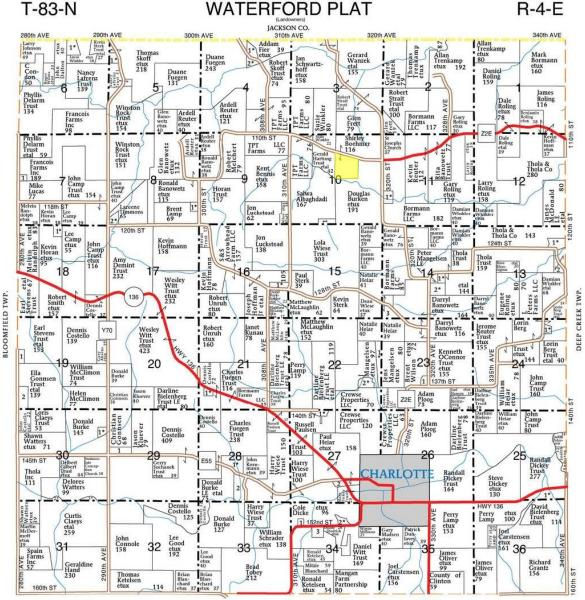
F.S.A. INFORMATION:

Farmland:	43
Crop Acres:	38.67
CRP Acres:	N/A
Wheat Base:	N/A
Wheat Yield:	N/A
Corn Base:	32.38 est.
Corn Yield:	153
Oat Base:	5.1 est.
Oat Yield:	59

APPROXIMATE BREAKDOWN OF ACRES:

Total Acres:	43
Tillable Acres:	38.67
CRP Acres:	
Farmstead:	
Roads:	2.33
Waterways:	2
Timber:	
Pasture:	

© 2017 Peoples Company We obtained this information from sources we believe to be reliable. However, we have not verified its accuracy and make no guarantee, warranty or representation about it. It is submitted subject to the possibility of errors, omissions, change of price, rental or other conditions, prior sole, lease or financing, or withdrawal without notice. We include projections, opinions, assumptions or estimates for example only and they may not represent current or future performance of the property. You and your tax and legal advisors should conduct your own investigation of the property and transaction.



WASHINGTON TWP.

WATERFORD TOWNSHIP SECTION 4

SECTION 4 1. Roling, Lawrence etux 11 2. Skolf Trust, Robert etux 11 SECTION 5 1. Henningsen Trust, Donald etux 9 SECTION 6 1. Sterk Trust, Kevin etal 15 SECTION 7 1. Metz, Melissa 8 SECTION 8

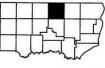
SECTION 8 1. Delk, John etal 8 © Farm & Home Publishers, Ltd.

- 2. Andersen, Frederick etux 10 SECTION 10 1. Wiese Trust, Lola 5 SECTION 11 1. Bormann, Ronald etux 14 SECTION 13 1. Immel, Joseph etux 13 2. Blanchard Bros LLC 12 SECTION 14 1. Mangelsen, Jan etux 5 2. LaBarr, David etal 9 3. Heiar, Natalie 21 SECTION 16 1. Rickertsen, Steve etux 9
- SECTION 18 1. Horan, Kevin etux 8 SECTION 19 1. Bates, Robin 5 2. Gonnsen Farms Inc 17 SECTION 21 1. Brusven, Todd etux 5 SECTION 22 1. Mangelsen, Jens etux 21 2. Petersen, Clint etux 11
- 2. Petersen, clint etux 11 <u>SECTION 23</u> 1. Dickey, Steven 5 <u>SECTION 24</u> 1. Chambers Jr, Michael

etux 6

- SECTION 25 1. Bielenberg Trust, David etux 23 SECTION 27 1. Trenkamp, Travis etux 8 2. Burken Trust, Bradley 9 <u>SECTION 20</u> 1. Kornmann, John etux 24 2. Burke, Donald 14 <u>SECTION 29</u> 1. Tracy, Richard 9 <u>SECTION 30</u> 1. Broadfoot, Kevin etux 8
 - SECTION 30 1. Broadfoot, Kevin etux 8 2. Claeys, Curtis etux 7 3. Claeys, Curtis etux 8 68

SECTION 34 1. Johnson, Ryan 5 2. Blanchard, Brent etux 7 3. McAleer, Joanne 12

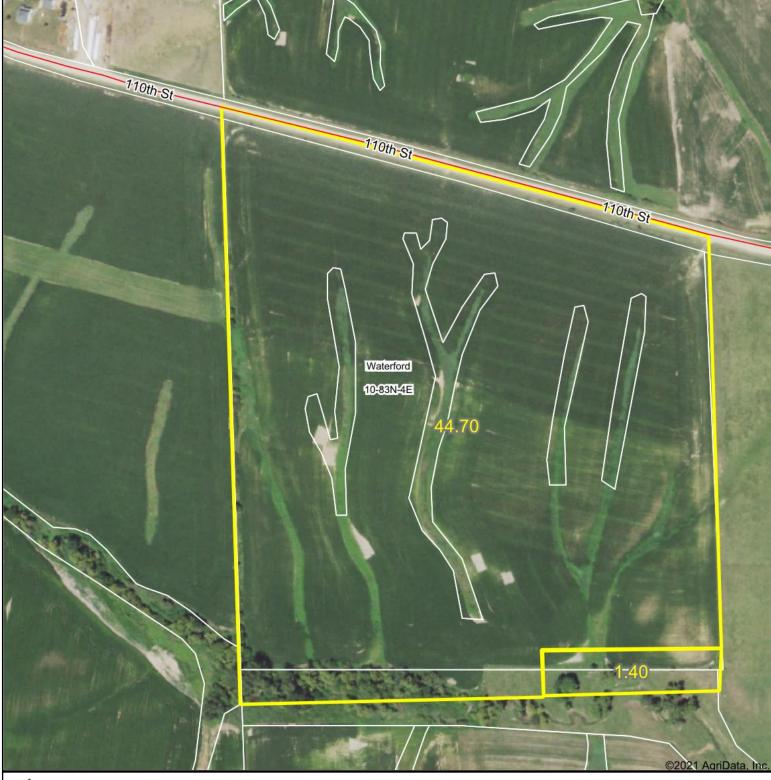


CLINTON CO., IA



Douglas R. Yegge 563-320-9900 Alan McNeil 563-321-1125 <u>www.yeggemcneilland.com</u>

Aerial Map - Tract #1 Total Acres







Map Center: 42° 0' 48.26, -90° 28' 46.11

Oft

620ft

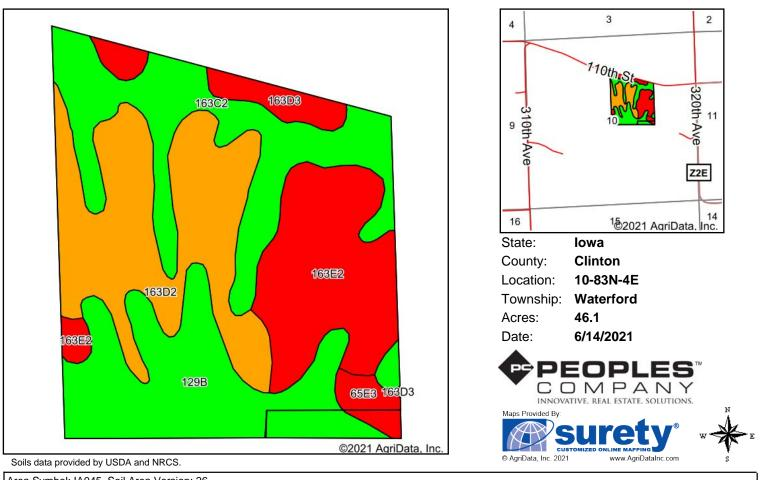
10-83N-4E Clinton County Iowa



310ft

Field borders provided by Farm Service Agency as of 5/21/2008.

Soils Map - Tract #1 Total Acres



Area Sy	Area Symbol: IA045, Soil Area Version: 26										
Code	Soil Description	Acres	Percent of field	CSR2 Legend	Non-Irr Class *c	*i Corn	*i Alfalfa	*i Soybeans	CSR2**	*n NCCPI Corn	*n NCCPI Soybeans
163D2	Fayette silt loam, 9 to 14 percent slopes, moderately eroded	12.66	27.5%		llle	164.8	4.6	47.8	46	79	63
163C2	Fayette silt loam, 5 to 9 percent slopes, moderately eroded	10.67	23.1%		llle	193.6	5.4	56.1	72	83	68
129B	Arenzville-Chaseburg complex, 1 to 5 percent slopes	10.38	22.5%		llw	0	0	0	73	85	84
163E2	Fayette silt loam, 14 to 18 percent slopes, moderately eroded	9.33	20.2%		IVe	140.8	3.9	40.8	35	75	59
163D3	Fayette silty clay loam, 9 to 14 percent slopes, severely eroded	1.98	4.3%		IVe	153.6	4.3	44.5	40	74	54
65E3	Lindley clay loam, 14 to 18 percent slopes, severely eroded	1.08	2.3%		VIIe	123.2	3.4	35.7	21	75	48
	Weighted Average					128	3.6	37.1	55	*n 80.2	*n 67.3

**IA has updated the CSR values for each county to CSR2.

*i Yield data provided by the ISPAID Database version 8.1.1 developed by IA State University.

*n: The aggregation method is "Weighted Average using all components" *c: Using Capabilities Class Dominant Condition Aggregation Method

Soils data provided by USDA and NRCS.



Tract 2



LEGAL DESCRIPTION:

33 acres in Section 10, Waterford Township, Clinton Co., Ia. Exact legal description to come form survey.

COMMENTS & BUILDING INFORMATION:

Tract 2: consists of 32.335 surveyed acres with approximately 26 Cropland acres carrying a CSR2 rating of 39. The primary soil types include Fayette & Chaseburg Silt Loams. The farm is located just North of Charlotte along 110th Street in Section 10 of Waterford Township, Clinton County, lowa. Not often does a farm of this caliber and magnitude come to the open market.

LEASE/FSA INFORMATION:

Farm Lease: The farm is leased for the remainder of the 2021 cropping season and will be open for 2022. Buyer to receive rent pro-ration.

SALE METHOD:

Tracts 1, 2 and 3 will be sold via the choice method on a per-acre basis. After tracts 1 through 3 are sold, tract 4 will be sold as a lump sum. Tracts will not be offered in their entirety at the conclusion of the auction.

TO CONTACT LISTING AGENT:

Call: Douglas R. Yegge Cell: 563.320.9900 Office: 563.659.8185 Doug@PeoplesCompany.com

Call: Alan McNeil Cell: 563.321.1125 Office: 563.659.8185 Alan@PeoplesCompany.com

Yeggemcneilland.com PeoplesCompany.com

TRACT #2

Tract 2 - Shirley E. Boehmer Estate - 32.335 Acres, Clinton County, IA

TOTAL SURVEYED ACRES:	32.335
TERMS:	10% earnest money day of the auction.
	Closing on or about Monday, Aug. 13, 2021
Price Per Acre:	
Owner:	Shirley E. Boehmer Estate
Operator:	Petersen
County & State:	Clinton Co., IA
Location:	3.5 miles North of Charlotte, IA
Possession Date:	At closing
Drainage Info:	Natural
Average Productivity:	39 CSR2
Taxable Acres:	33 est.
Net RE Taxes:	\$1,005 est.
Taxes Payable In:	2020-2021
Topography:	Level

F.S.A. INFORMATION:

Farmland:	32.335
Crop Acres:	26 est.
CRP Acres:	N/A
Wheat Base:	N/A
Wheat Yield:	N/A
Corn Base:	16.5 est.
Corn Yield:	153 est.
Oat Base:	2.6 est.
Oat Yield:	59 est.

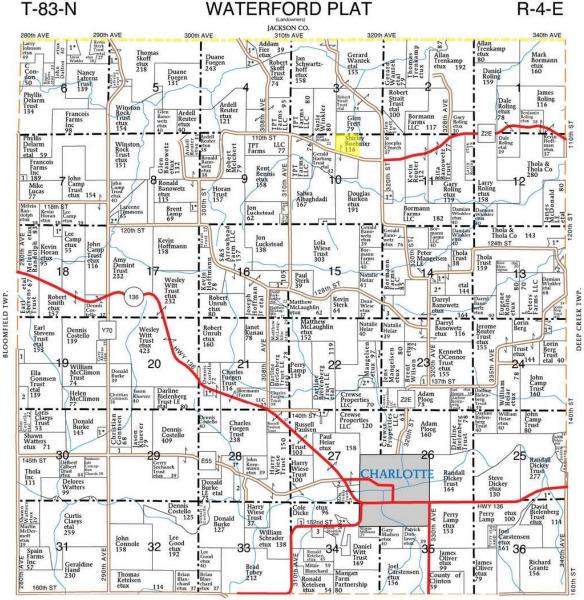
APPROXIMATE BREAKDOWN OF ACRES:

Total Acres:	32.335
Tillable Acres:	26
CRP Acres:	
Farmstead:	
Roads:	4
Waterways:	3
Timber:	
Pasture:	

PeoplesCompany.com 563.659.8185

700 6th Ave DeWitt, Iowa 52742

© 2017 Peoples Company We obtained this information from sources we believe to be reliable. However, we have not verified its accuracy and make no guarantee, warranty or representation about it. It is submitted subject to the possibility of errors, omissions, change of price, rental or other conditions, prior sale, lease or financing, or withdrawal without notice. We include projections, opinions, assumptions or estimates for example only and they may not represent current or future performance of the property. You and your tax and legal advisors should conduct your own investigation of the property and transaction.



WASHINGTON TWP.

WATERFORD TOWNSHIP SECTION 4

- SECTION 4 1. Roling, Lawrence etux 11 2. Skolf Trust, Robert etux 11 SECTION 5 1. Henningsen Trust, Donald etux 9 SECTION 6 1. Sterk Trust, Kevin etal 15 SECTION 7 1. Metz, Melissa 8 SECTION 8
- 1. Delk, John etal 8 © Farm & Home Publishers, Ltd.

2. Andersen, Frederick etux 10 <u>SECTION 10</u> 1. Wiese Trust, Lola 5 <u>SECTION 11</u> 1. Bormann, Ronald etux 14 <u>SECTION 13</u> 1. Immel, Joseph etux 13 2. Blanchard Bros LLC 12 <u>SECTION 14</u> 1. Mangelsen, Jan etux 5 2. LaBarr, David etal 9 3. Heiar, Natalie 21 <u>SECTION 16</u> 1. Rickertsen, Steve etux 9

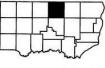
- SECTION 18 1. Horan, Kevin etux 8 SECTION 19 1. Bates, Robin 5 2. Gonnsen Farms Inc 17 SECTION 21 1. Brusven, Todd etux 5 SECTION 22 1. Mangelsen, Jens etux 21
- 2. Petersen, Clint etux 11 <u>SECTION 23</u> 1. Dickey, Steven 5 <u>SECTION 24</u> 1. Chambers Jr, Michael

etux 6

- SECTION 25 1. Bielenberg Trust, David etux 23 SECTION 27 1. Trenkamp, Travis etux 8 2. Burken Trust, Bradley 9 SECTION 20 1. Kornmann, John etux 24 2. Burke, Donald 14 SECTION 29 1. Tracy, Richard 9 SECTION 30 1. Broadford Kevin etux 8
 - 1. Broadfoot, Kevin etux 8 2. Claeys, Curtis etux 7 3. Claeys, Curtis etux 8

68

SECTION 34 1. Johnson, Ryan 5 2. Blanchard, Brent etux 7 3. McAleer, Joanne 12

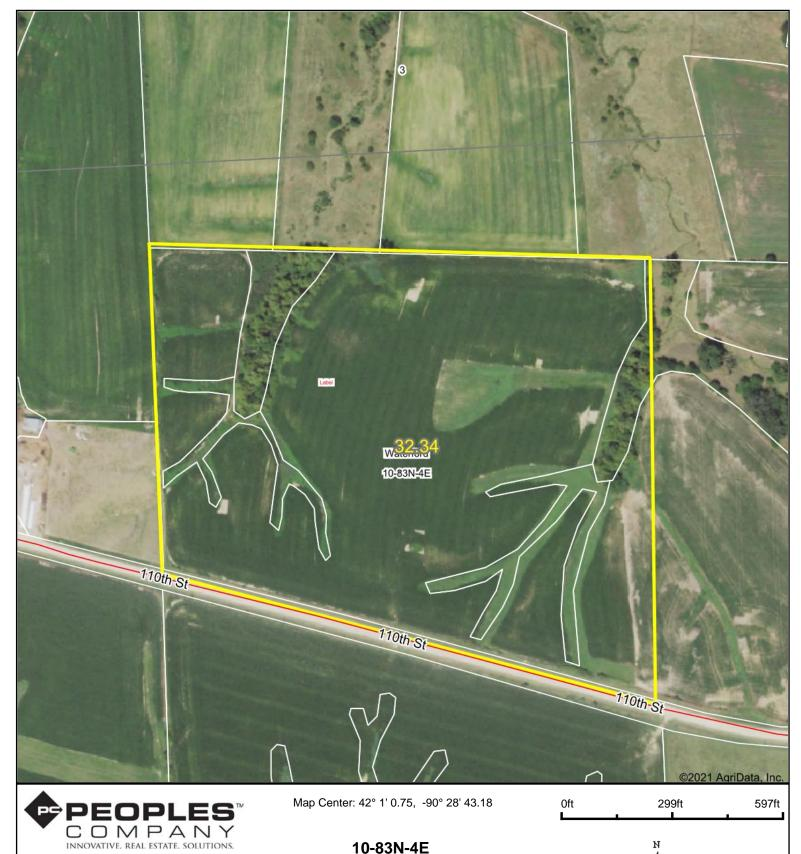


CLINTON CO., IA



Douglas R. Yegge 563-320-9900 Alan McNeil 563-321-1125 <u>www.yeggemcneilland.com</u>

Aerial Map - Tract #2



10-83N-4E Clinton County Iowa



Field borders provided by Farm Service Agency as of 5/21/2008.

AgriDat

c.com

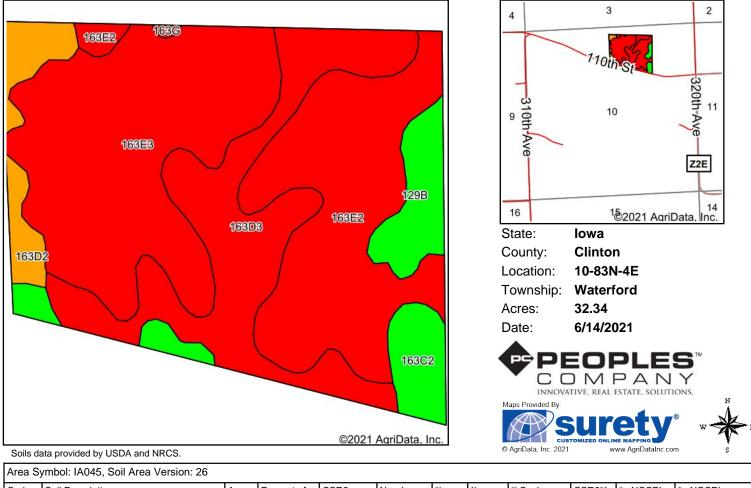
suret

vided By

© AgriData, Inc. 2021

CUST

Soils Map - Tract #2



7											
Code	Soil Description	Acres	Percent of field	CSR2 Legend	Non-Irr Class *c	*i Corn	*i Alfalfa	*i Soybeans	CSR2**	*n NCCPI Corn	*n NCCPI Soybeans
163E3	Fayette silty clay loam, 14 to 18 percent slopes, severely eroded	10.89	33.7%		Vle	129.6	3.6	37.6	29	70	50
163E2	Fayette silt loam, 14 to 18 percent slopes, moderately eroded	8.83	27.3%		IVe	140.8	3.9	40.8	35	75	59
163D3	Fayette silty clay loam, 9 to 14 percent slopes, severely eroded	7.40	22.9%		IVe	153.6	4.3	44.5	40	74	54
163C2	Fayette silt loam, 5 to 9 percent slopes, moderately eroded	1.91	5.9%		llle	193.6	5.4	56.1	72	83	68
129B	Arenzville-Chaseburg complex, 1 to 5 percent slopes	1.66	5.1%		llw	0	0	0	73	85	84
163D2	Fayette silt loam, 9 to 14 percent slopes, moderately eroded	1.59	4.9%		llle	164.8	4.6	47.8	46	79	63
163G	Fayette silt loam, 25 to 40 percent slopes	0.06	0.2%		VIIe	102.4	2.9	29.7	5	20	10
	•	•		Weight	ed Average	137	3.8	39.7	38.7	*n 74.2	*n 56.7

**IA has updated the CSR values for each county to CSR2.

*i Yield data provided by the ISPAID Database version 8.1.1 developed by IA State University.

*n: The aggregation method is "Weighted Average using all components"

*c: Using Capabilities Class Dominant Condition Aggregation Method

Soils data provided by USDA and NRCS.



Tract 3



LEGAL DESCRIPTION:

35 acres in Section 10, Waterford Township, Clinton Co., Ia. Exact legal description to come form survey.

COMMENTS & BUILDING INFORMATION:

Tract 1: consists of 34.516 surveyed acres with approximately 26.9 Cropland acres carrying a CSR2 rating of 38.4. The primary soil types include Fayette & Arenzville-Chaseburg Silt Loams. The farm is located just North of Charlotte along 110th Street in Section 10 of Waterford Township, Clinton County, Iowa. Not often does a farm of this caliber and magnitude come to the open market.

LEASE/FSA INFORMATION:

Farm Lease: The farm is leased for the remainder of the 2021 cropping season and will be open for 2022. Buyer to receive rent pro-ration.

SALE METHOD:

Tracts 1, 2 and 3 will be sold via the choice method on a per-acre basis. After tracts 1 through 3 are sold, tract 4 will be sold as a lump sum. Tracts will not be offered in their entirety at the conclusion of the auction.

TO CONTACT LISTING AGENT:

Call: Douglas R. Yegge Cell: 563.320.9900 Office: 563.659.8185 Doug@PeoplesCompany.com

Call: Alan McNeil Cell: 563.321.1125 Office: 563.659.8185 Alan@PeoplesCompany.com

Yeggemcneilland.com PeoplesCompany.com

TRACT #3

Tract 3 - Shirley E. Boehmer Estate - 34.516 Acres, Clinton County, IA

TOTAL SURVEYED ACRES:	34.516
TERMS:	10% earnest money day of the auction.
	Closing on or about Monday, Aug. 13, 2021
Price Per Acre:	
Owner:	Shirley E. Boehmer Estate
Operator:	Petersen
County & State:	Clinton Co., IA
Location:	3.5 miles North of Charlotte, IA
Possession Date:	At closing
Drainage Info:	Natural
Average Productivity:	38.4 CSR2
Taxable Acres:	35 est.
Net RE Taxes:	\$1,066 est.
Taxes Payable In:	2020-2021
Topography:	Level

F.S.A. INFORMATION:

Farmland:	34.516.
Crop Acres:	26.9 est.
CRP Acres:	N/A
Wheat Base:	N/A
Wheat Yield:	N/A
Corn Base:	17.22 est.
Corn Yield:	153 est.
Oat Base:	2.7 est.
Oat Yield:	59 est.

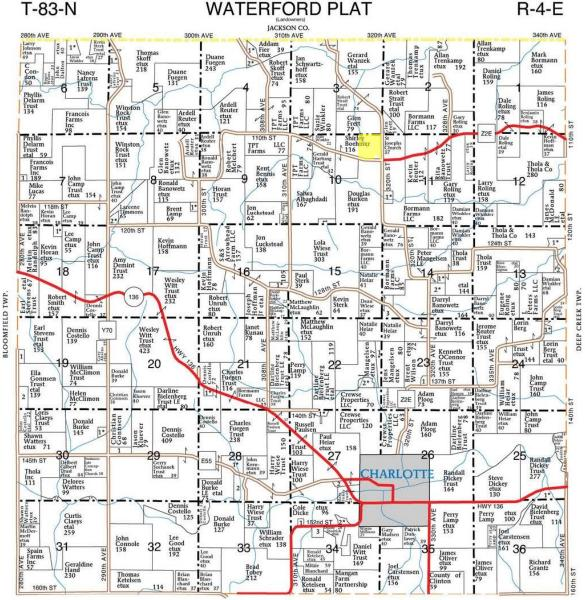
APPROXIMATE BREAKDOWN OF ACRES:

Total Acres:	34.516
Tillable Acres:	26.9
CRP Acres:	
Farmstead:	
Roads:	6.1
Waterways:	2
Timber:	
Pasture:	

PeoplesCompany.com 563.659.8185

700 6th Ave DeWitt, Iowa 52742

© 2017 Peoples Company We obtained this information from sources we believe to be reliable. However, we have not verified its accuracy and make no guarantee, warranty or representation about it. It is submitted subject to the possibility of errors, omissions, change of price, rental or other conditions, prior sale, lease or financing, or withdrawal without notice. We include projections, opinions, assumptions or estimates for example only and they may not represent current or future performance of the property. You and your tax and legal advisors should conduct your own investigation of the property and transaction.



WASHINGTON TWP

WATERFORD TOWNSHIP SECTION 4

1. Roling, Lawrence etux 11 2. Skoff Trust, Robert etux 11 SECTION 5 1. Henningsen Trust, Donald etux 9 SECTION 6 1. Sterk Trust, Kevin etal 15 **SECTION 7** 1. Metz, Melissa 8 SECTION 8

© Farm & Home Publishers, Ltd.

1. Delk, John etal 8

2. Andersen, Frederick etux 10 SECTION 10 1. Wiese Trust, Lola 5 SECTION 11 1. Bormann, Ronald etux 14 SECTION 13 1. Immel, Joseph etux 13 2. Blanchard Bros LLC 12 SECTION 14 1. Mangelsen, Jan etux 2. LaBarr, David etal 9 lsen, Jan etux 5 3. Heiar, Natalie 21 SECTION 16 Rickertsen, Steve etux 9

- SECTION 18 1. Horan, I SECTION 19 Kevin etux 8 1. Bates, Robin 5 2. Gonnsen Farms Inc 17 SECTION 21 1. Brusven, Todd etux 5 SECTION 22 1. Mangelsen, Jens etux 21
- 2. Petersen, Clint etux 11 SECTION 23 1. Dickey, Steven 5 SECTION 24 1. Cha rs Jr, Michae

etux 6

SECTION 29 1. Tracy, Richard 9 SECTION 30 1. Broadfoot, Kevin etux 8 2. Claeys, Curtis etux 7 3. Claeys, Curtis etux 8

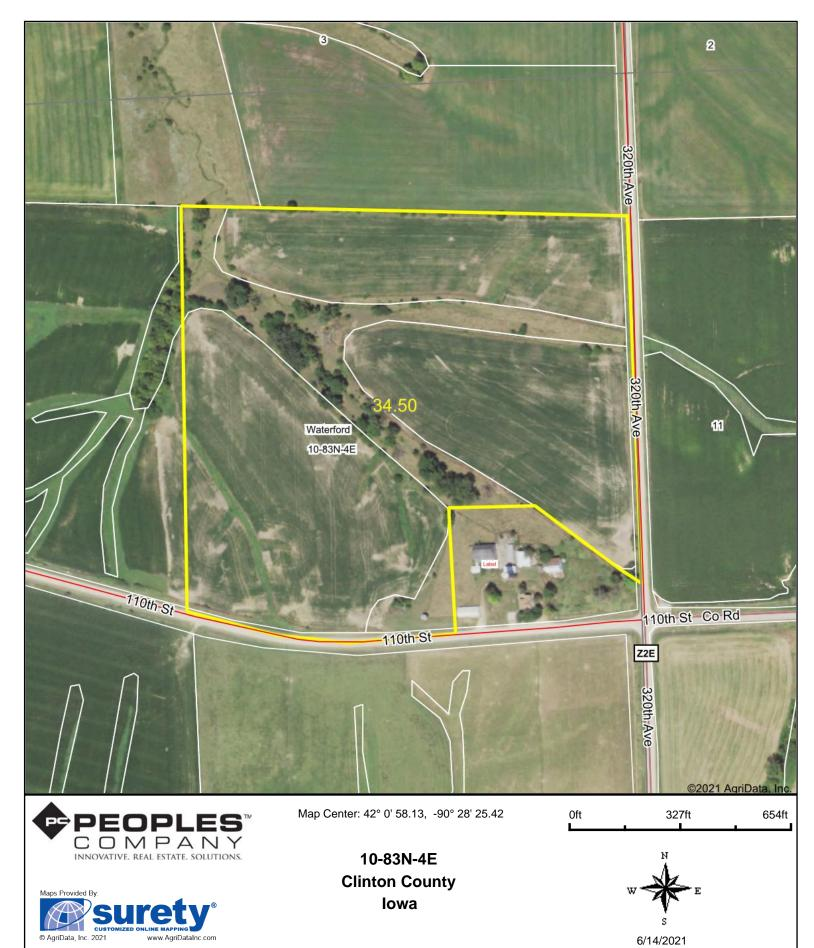
- SECTION 34 1. Johnson, Ryan 5 2. Blanchard, Brent etux 7 3. McAleer, Joanne 12
- SECTION 25 1. Bielenberg Trust, David etux 23 SECTION 27 1. Trenkamp, Travis etux 8 2. Burken Trust, Bradley 9 SECTION 28 1. Korgmenn, John etux 1. Kornmann, John etux 24 Burke, Donald 14

CLINTON CO., IA



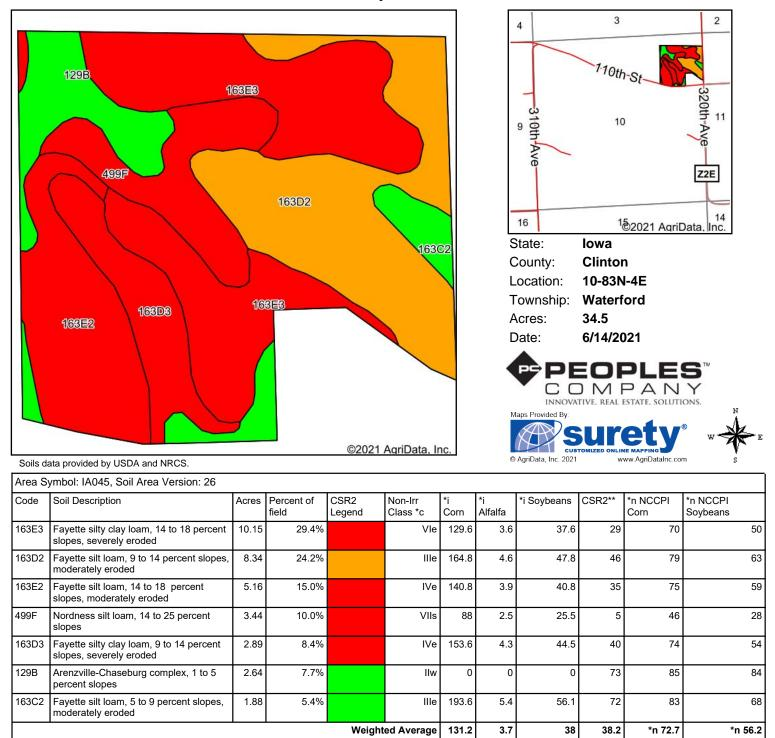
Douglas R. Yegge 563-320-9900 Alan McNeil 563-321-1125 www.yeggemcneilland.com

Aerial Map - Tract #3



Field borders provided by Farm Service Agency as of 5/21/2008.

Soils Map - Tract #3



**IA has updated the CSR values for each county to CSR2.

*i Yield data provided by the ISPAID Database version 8.1.1 developed by IA State University.

*n: The aggregation method is "Weighted Average using all components'

*c: Using Capabilities Class Dominant Condition Aggregation Method

Soils data provided by USDA and NRCS.



LEGAL DESCRIPTION:

3.15 acres in Section 10, Waterford Township, Clinton Co., la. Exact legal description to come form survey.

COMMENTS & BUILDING INFORMATION:

Tract 4 consists of 3.969 surveyed acres. This acreage includes a 1,376 sq. ft. house and several outbuildings. The farm is located just North of Charlotte along 110th Street in Section 10 of Waterford Township, Clinton County, Iowa.

SALE METHOD:

Tracts 1, 2 and 3 will be sold via the choice method on a per-acre basis. After tracts 1 through 3 are sold, tract 4 will be sold as a lump sum. Tracts will not be offered in their entirety at the conclusion of the auction.

TO CONTACT LISTING AGENT:

Call: Douglas R. Yegge Cell: 563.320.9900 Office: 563.659.8185 Doug@PeoplesCompany.com

Call: Alan McNeil Cell: 563.321.1125 Office: 563.659.8185 Alan@PeoplesCompany.com

Yeggemcneilland.com PeoplesCompany.com

TRACT #4

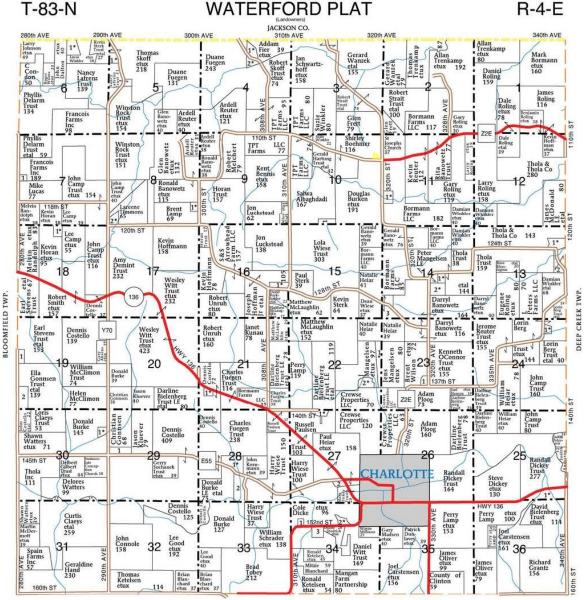
Tract 4 - Shirley E. Boehmer Estate - 3.969 Acres, Clinton County, IA

3194 110th St., Charlotte, IA



PeoplesCompany.com 563.659.8185 700 6th Ave DeWitt, Iowa 52742

© 2017 Peoples Company We obtained this information from sources we believe to be reliable. However, we have not verified its accuracy and make no guarantee, warranty or representation about it. It is submitted subject to the possibility of errors, omissions, change of price, rental or other conditions, prior sale, lease or financing, or withdrawal without notice. We include projections, opinions, assumptions or estimates for example only and they may not represent current or future performance of the property. You and your tax and legal advisors should conduct your own investigation of the property and transaction.



WASHINGTON TWP.

WATERFORD TOWNSHIP SECTION 4

SECTION 4 1. Roling, Lawrence etux 11 2. Skolf Trust, Robert etux 11 SECTION 5 1. Henningsen Trust, Donald etux 9 SECTION 6 1. Sterk Trust, Kevin etal 15 SECTION 7 1. Metz, Melissa 8 SECTION 8

© Farm & Home Publishers, Ltd.

1. Delk, John etal 8

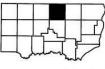
2. Andersen, Frederick etux 10 <u>SECTION 10</u> 1. Wiese Trust, Lola 5 <u>SECTION 11</u> 1. Bormann, Ronald etux 14 <u>SECTION 13</u> 1. Immel, Joseph etux 13 2. Blanchard Bros LLC 12 <u>SECTION 14</u> 1. Mangelsen, Jan etux 5 2. LaBarr, David etal 9 3. Heiar, Natalie 21 <u>SECTION 16</u> 1. Rickertsen, Steve etux 9

- SECTION 18 1. Horan, Kevin etux 8 SECTION 19 1. Bates, Robin 5 2. Gonnsen Farms Inc 17 SECTION 21 1. Brusven, Todd etux 5 SECTION 22 1. Mangelsen, Jens etux 21
- 2. Petersen, Clint etux 11 <u>SECTION 23</u> 1. Dickey, Steven 5 <u>SECTION 24</u> 1. Chambers Jr, Michael

etux 6

- SECTION 25 1. Bielenberg Trust, David etux 23 SECTION 27 1. Trenkamp, Travis etux 8 2. Burken Trust, Bradley 9 <u>SECTION 28</u> 1. Kornmann, John etux 24 2. Burke, Donald 14 <u>SECTION 29</u> 1. Tracy, Richard 9 <u>SECTION 30</u> 1. Broadfoot, Kevin etux 8
- 1. Broadfoot, Kevin etux 8 2. Claeys, Curtis etux 7 3. Claeys, Curtis etux 8 68

SECTION 34 1. Johnson, Ryan 5 2. Blanchard, Brent etux 7 3. McAleer, Joanne 12

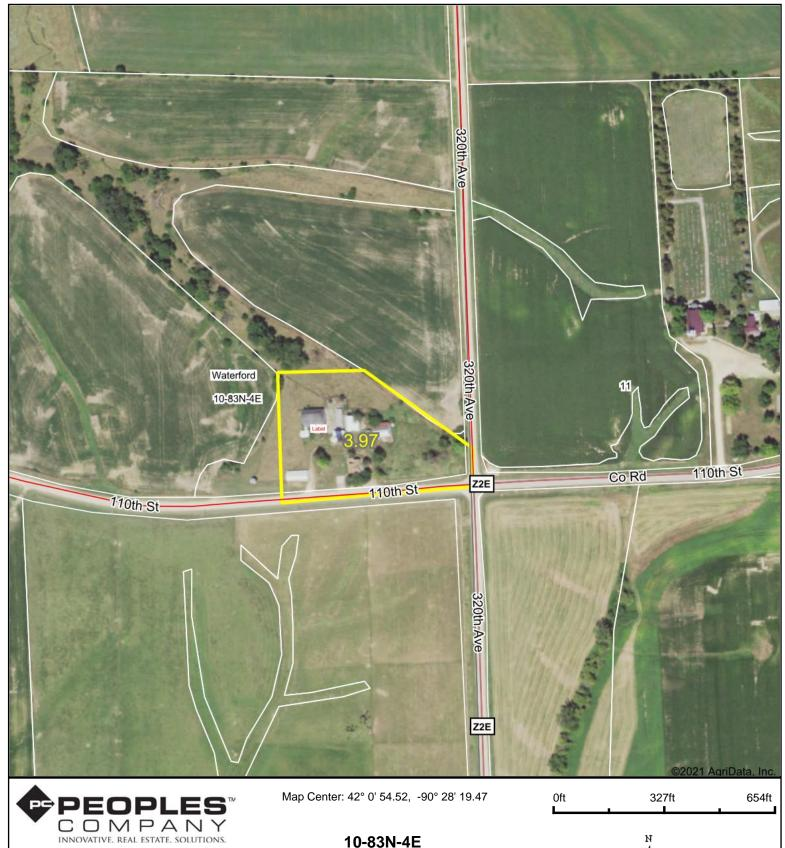


CLINTON CO., IA



Douglas R. Yegge 563-320-9900 Alan McNeil 563-321-1125 <u>www.yeggemcneilland.com</u>

Aerial Map - Tract #4



10-83N-4E Clinton County Iowa



Field borders provided by Farm Service Agency as of 5/21/2008.

AgriDat

nc.com

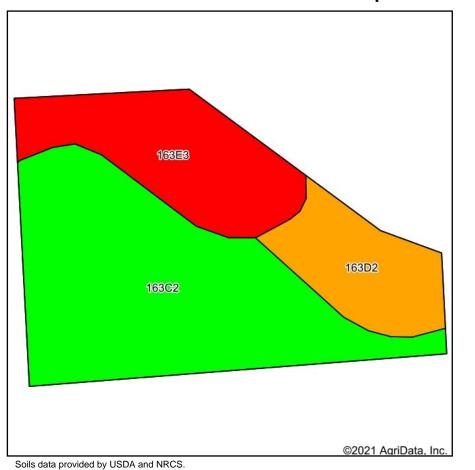
suret

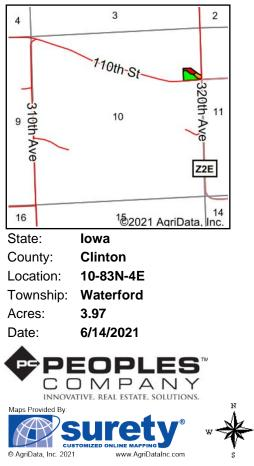
vided By

© AgriData, Inc. 2021

CUS.

Soils Map - Tract #4





Area S	Area Symbol: IA045, Soil Area Version: 26										
Code	Soil Description	Acres	Percent of field	CSR2 Legend	Non-Irr Class *c	*i Corn	*i Alfalfa	*i Soybeans	CSR2**	*n NCCPI Corn	*n NCCPI Soybeans
163C2	Fayette silt loam, 5 to 9 percent slopes, moderately eroded	2.28	57.4%		llle	193.6	5.4	56.1	72	83	68
163E3	Fayette silty clay loam, 14 to 18 percent slopes, severely eroded	1.02	25.7%		Vle	129.6	3.6	37.6	29	70	50
163D2	Fayette silt loam, 9 to 14 percent slopes, moderately eroded	0.67	16.9%		llle	164.8	4.6	47.8	46	79	63
	Weighted Average				172.3	4.8	49.9	56.6	*n 79	*n 62.5	

 $^{\star\star}\text{IA}$ has updated the CSR values for each county to CSR2.

*i Yield data provided by the ISPAID Database version 8.1.1 developed by IA State University.

*n: The aggregation method is "Weighted Average using all components"

*c: Using Capabilities Class Dominant Condition Aggregation Method

Soils data provided by USDA and NRCS.



"As Is" Addendum



Once accepted and agreed to, a Purchase Contract on a property sold "As-Is" is a binding contract to all parties.

If Buyer wants to inspect for property condition information, they should inspect property **prior** to making an offer. This form Part (1) conforms to this understanding.

If Seller would agree to allow a Buyer the right to cancel the Purchase Agreement after inspections, complete Part (2).

If Seller may negotiate on potential repairs, complete Part (3).

Seller	Estate of Shirley E. Boehmer
Buyer	
Property Address	3194 110th St.
	Charlotte, IA 52731

- (1) The property is sold in the condition presented. Any inspections, including but not limited to termite, building, mechanical, plumbing, environmental, cosmetic, or structural inspection is waived by the Buyer. No repairs or corrections will be made by the Seller.
- While the property is being sold "As-Is", the Buyer requests a building, mechanical, termite, structural or environmental inspection to determine the status of the property. This option includes the right of the Buyer to cancel this contract if the results of the inspections are unsatisfactory. Seller will make no repairs.
- (3) While the property is being sold "As-Is", the Buyer is entitled to all rights allowed in the termite, building, mechanical, structural and environmental inspection clauses of the contract, including the right to ask for repairs. It is understood that the Seller's position may be to deny any requests for repairs. If parties cannot agree in writing to repairs, the Offer for Real Estate shall be void and Earnest Money returned to Buyer.

It is further understood by all parties that an "As-Is" sale does not relieve the Seller of the obligation to properly fill out a Seller's Property Condition form (when required), and that all real estate licensees must disclose all Material Adverse Facts of which he/she has knowledge or which are readily available or observable relating the condition of the property.

Shr y Boeh Est. 4 arth Mile POA	5-24-2	1	
Setler	Date	Buyer	Date
	-	[
Seller	Date	Buyer	Date
		© Copyright 10/2007 Iowa	Association of REALTORS



SEPTIC SYSTEM INSPECTION AND REPAIR ADDENDUM



This agreement is an addendum to the Offer for Real Estate dated 06/30/2021

between Seller(s) Estate of Shirley E. Boehmer and Buyer(s)

Property Address:

3194 110th St., Charlotte, IA 52731

Purpose of Addendum: Iowa Code 455B.172 mandates the inspection of septic systems, unless exempt, prior to the transfer of property. The Code applies to transfer of property which includes at least one but not more than four dwelling units. This property has a septic system and is not connected to a sanitary sewer system.

Exempt Properties: Properties exempted from the Septic System Inspection Requirements include (IA Code 455B.172): Bare ground; property containing 5 or more dwellings units; court ordered transfers; foreclosures; lenders selling foreclosed properties; fiduciaries in the course of an administration of an decedent's estate, guardianship, conservatorship, or trust; between joint tenants or tenants in common; intra family transfers; between divorcing spouses; transfers, for which consideration is \$500 or less; certain intra-family or intra-company business organization transfers; properties which have been inspected within the last two years.

Also, the inspection requirement does not apply to a transfer in which the transferce intends to demolish or raze the building. An Iowa Department of Natural Resources (DNR) form must be used to certify the intent to raze or destroy.

Seller(s) certifies that the property is exempt from the requirement(s) of Iowa Code 455B because one of the above exemptions apply. If so, Seller(s) may stop here. The Exemption will need to be filled in on the Groundwater Hazard Statement.

Sud Rich al	Why Mille POA		
separation brene Exe	Date	Seller	Date
Buyer	Date	Buver	Date

Section I:

S

Seller's Disclosure Statement: Sellers warrant, to the best of their knowledge, that the septic system is entirely located on the above property is in good working order at the time of this offer. Brokerage makes no statements or warranty as to the septic system. Seller authorizes Agent to provide a copy of this statement to any person or entity in connection with actual or anticipated sale of the property or as otherwise provided by law. This statement shall not be a warranty of any kind by Seller or Seller's Agent and shall not be intended as a substitute for any other inspection the purchaser may wish to obtain.

Has the system been inspected by a DNR certified inspector within 2 years, or pumped/cleaned within 3 years? Yes[\square No[] \square nknown[] \square

Date of inspection	Unknown[
Date system last cleaned/pumped	Unknown[
(Note: If inspected within 2 years of closing date, sy may not need pumping/cleaning.)	stem may not need inspection and if pumped within 3 years
Any known problems? Yes 🔲 If Yes, Explain	
No Unknown General location of system	

Unknown

Location Unknown Age Age Attached additional pages if necessary.

orial#	026642-300149-31495	37				
		Peoples Company	andre	wifinen	lescomo	any com 1