

LAND FOR SALE

99 ACRES M/L

BOONE COUNTY, ILLINOIS

LISTING #15489



DOUGLAS R. YEGGE

C: 563-320-9900 O: 563-659-8185

Doug@PeoplesCompany.com

ALAN MCNEIL

C: 563-321-1125 O: 563-659-8185 Alan@PeoplesCompany.com

YEGGEMCNEILLAND.COM

700 6th Ave 563-659-8185 DeWitt, Iowa 52742



LAND FOR SALE

Johnson, 99 Acres M/L, Boone County, II

LEGAL DESCRIPTION: The South 1/2 of the Northeast 1/4, excluding the acreage, and the South 30 acres on the Northeast 1/4 of the Northeast 1/4, Section 30, Township 46 North, Range 4 East.

COMMENTS & BUILDING INFORMATION:

Peoples company is proud to represent the sale of 99 acres m/l located Northeast of Poplar Grove Illinois. The farmland consists of 98.41 NHEL FSA Crop acres carrying a PI of 133.8. The primary Soil types include Atterberry and Sable silt loams. There are several competing grain marketing options located nearby and grant access to the surrounding area with close proximity to I-39 and I-90.

The property is located on Beaverton Road in Section 30, LeRoy Township, Boone Co. IA (30-46N-4E).

LEASE/FSA INFORMATION:

The farm is leased for the 2021 season and it is the sellers desire to close at the end of the year. (Call agent for details).

TO CONTACT LISTING AGENT:

Call: Douglas R. Yegge Cell: 563.320.9900 Office: 563.659.8185

Doug@PeoplesCompany.com

Call: Alan McNeil Cell: 563.321-1125 Office: 563.659.8185

Alan@PeoplesCompany.com

Yeggemcneilland.com

TOTAL ACRES:	99
PRICE:	\$990,000
Price Per Acre:	\$10,000
Owner:	Johnson
Operator:	Johnson
County & State:	Boone Co., IL
Location:	3 mi. North of Poplar Grove, IL
Possession Date:	As agreed
Drainage Info:	Tiled
Average Productivity:	133.8
Taxable Acres:	99 est.
Net RE Taxes:	\$4,914 est.
Taxes Payable In:	2020
Topography:	Level

F.S.A. INFORMATION (ESTIMATED):

Farmland:	99 est.
Crop Acres:	98.41 est.
Effective DCP Cropland	98.41 est.
Corn Base:	54.01 est.
Corn Yield:	124
Soybean Base:	41.18 est.
Soybean Yield:	44
Oat Base:	3.21 est.
Oat Yield:	60

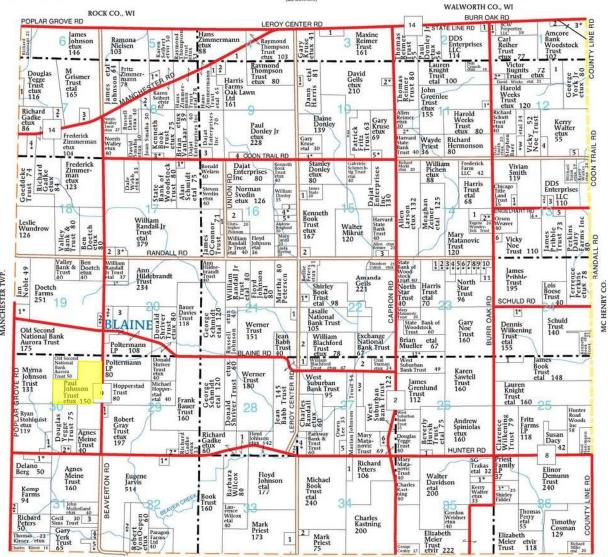
APPROXIMATE BREAKDOWN OF ACRES:

Total Acres:	99
Tillable Acres:	98.41 est.
CRP Acres:	
Farmstead:	
Roads:	.59
Waterways:	
Timber:	
Pasture:	

700 6th Ave DeWitt, Iowa 52742

563-659-8185





POPLAR GROVE TWP.

BOONE TWP.

LEROY TOWNSHIP

- SECTION 1
- Vrba Jr, William 6 Marquez, Maritza 5
 Appenfeldt Trust,
- Howard 16
- SECTION 2
- 1. Restoration America Inc 5
- SECTION 3
- 1. Jurkiw Trust 13 SECTION 4
- Harris Farms Oak Lawn Ltd 17
- SECTION 7 1. Total Realty 401K
- Savings Plan 8
- Yegge Trust, Douglas
- Goeddeke, Robert 10
 Goeddeke Trust, Harold
- **SECTION 8**
- 1. Johnson, James 10

© Farm & Home Publishers, Ltd.

- 2. Wollslair, Kevin 10 Rodriguez, Juan 5 **SECTION 9**
- Zimmermann, Esther 5
- Heilizer, Glenn 9 Buehler, Henry 10
- Svedin, Peter 9
- SECTION 10 1. Kenney, Kerry 5
- Dahl, Brian 5
- Muzzillo, Joseph 15
- Donley, Stanley 10
- Taylor, James 6 SECTION 11 Ferretti, Peter 5
- 2. King, David 10 SECTION 12
- Amcore Bank
- Woodstock Trust 20
- Swanson, Carl 5 Bartlett Jr. Richard 13
- Walter, LeRoy 10 Voss, Martin 5
- **SECTION 13** 1. Ulrich Sr, David 5

- 2. Hermonson, John 5
- Carle, Ray 5 Kitson, Andrew 5

 - SECTION 14

 - Weldon, John 5

 - SECTION 16
 - Svedin, Robert 14

 - Stamm, Dean 10 Aguirre, Mario 10
 - 1. Richardson, James 5 2. Randall III, William 5
 - SECTION 19

- 2. Doetch, Ronald 5
- **Edwards Trust, Donald**
- Weaver, Sara 5
- 1. Sass, Robert 15
- **SECTION 15**
- 1. Koura, Larry 5
- 2. Ritzert Trust, LeRoy 8 3. Arabinko, John 5
- 1. Justen, Harold 9
- Mikrut, Stephen 5
- SECTION 17
- Albrecht, Jon 5

- SECTION 20 1. Koch Jr. Richard 6
 - Johnson, Alan 13 Dredske Trust, Sally 28
 - **SECTION 21**
 - Swenson, Randy 6
 SECTION 22
 Swenson, Warren 5
 - Babb Trust, Jean 15
 - SECTION 23 Anderson, William 5
 - Elliot, John 5 Berglund, Gunnar 11 Jenkins, Thomas 6
 - Streit, Tyler 6 Lukstein, James 6
 - Paulin Trust, Lawrence Stephan, John 5
 - 9. Reedy, George 5 10. Pichen, William 10
 - 11. Lange Trust, Terrin 10 12. Grenlund Trust, Steven

32

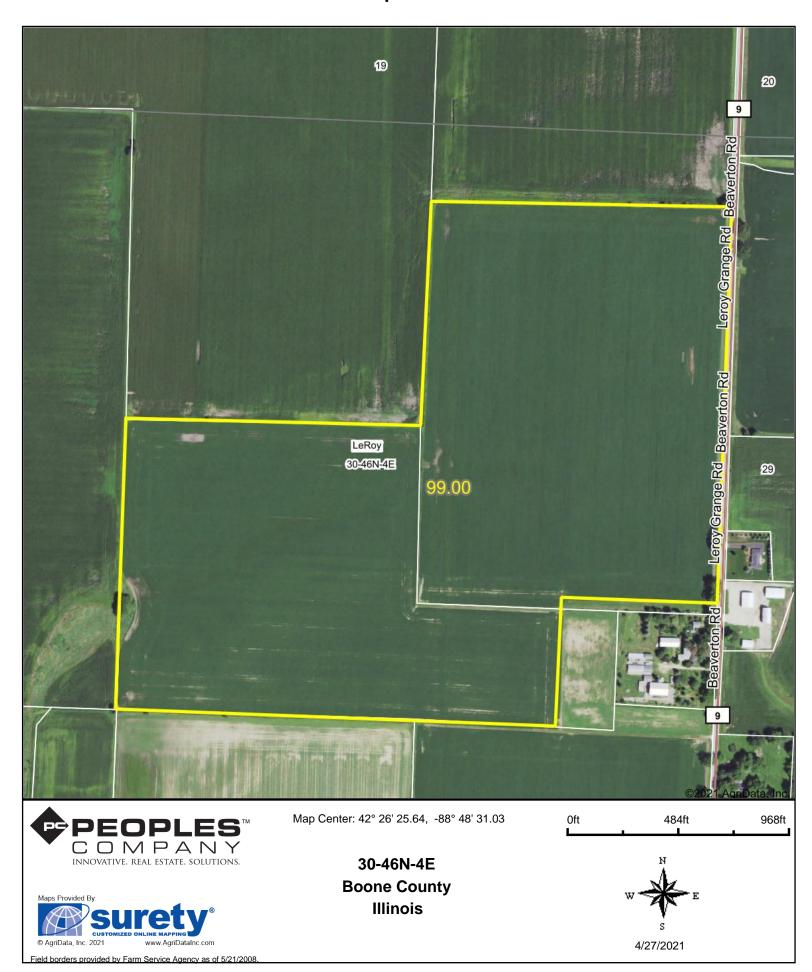
- SECTION 24 1. Gratz, Jason 5 SECTION 25
- 1. Book Trust 12 SECTION 26
- Safe Farm LLC 5 SECTION 27 Babb Trust, Jean 5
- 2. Exchange National Bank
- & Trust Trust 15 Grenlund Trust, Steven
- Liotta, Leroy 16 5. McRoberts, Iva 5
- Vink Trust, Alan 10 SECTION 28 Wilcox Jr, Laurence 20
- 2. Liotta, Leroy 9 SECTION 29 Vermett, Vincent 5
 Burton, Donald 5
- SECTION 30 1. Crull, Bradley 11 2. Miller, John 5

- **SECTION 31**
- Crull, Bradley 15
- Waterman, Donald 5
 Sims Trust, Robin 10
- Petry, Jeffrey 5 Kase, Edward 10 SECTION 32
- Lockwood, Travis 5
 Kuczynski, Robert 2 Kuczynski, Robert 20 SECTION 33 1. Drewry, George 10
- SECTION 34
- Johnson Trust, Marian
 10 2. Kleive, Julie 5
- SECTION 35 1. Walter, Kevin 10 **SECTION 36**
- 1. Fidder, Brad 5

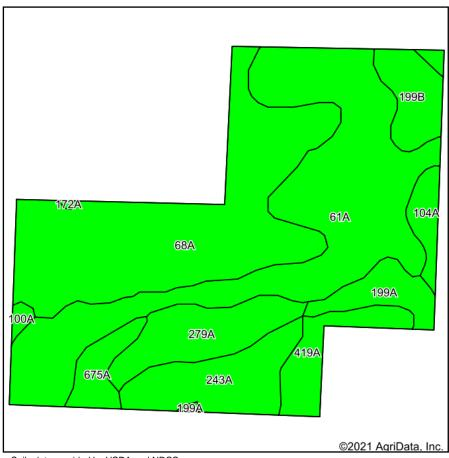
BOONE CO., IL

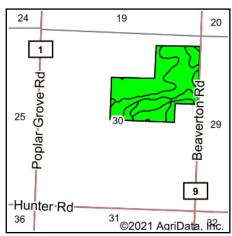


Aerial Map - Total Acres



Soils Map - Total Acres





State: Illinois
County: Boone
Location: 30-46N-4E
Township: LeRoy
Acres: 99

Date: 4/27/2021







Soils data provided by USDA and NRCS.

Area Sy	mbol: IL007, Soil Area Version:	14								
Code	Soil Description	Acres	Percent of field	II. State Productivity Index Legend	Corn Bu/A	Soybeans Bu/A	Wheat Bu/A	Oats Bu/A b	Alfalfa d hay, T/A	Crop productivity index for optimum management
61A	Atterberry silt loam, 0 to 2 percent slopes	34.26	34.6%		182	56	71	98	0.00	132
68A	Sable silty clay loam, 0 to 2 percent slopes	30.58	30.9%		192	63	74	99	0.00	143
243A	St. Charles silt loam, 0 to 2 percent slopes	8.15	8.2%		168	52	65	87	5.14	122
279A	Rozetta silt loam, 0 to 2 percent slopes	7.55	7.6%		164	51	65	84	5.27	120
419A	Flagg silt loam, 0 to 2 percent slopes	4.47	4.5%		162	52	63	83	5.02	119
**199B	Plano silt loam, 2 to 5 percent slopes	4.33	4.4%		**192	**59	**73	**102	**6.95	**141
199A	Plano silt loam, 0 to 2 percent slopes	3.90	3.9%		194	60	74	103	7.02	142
675A	Greenbush silt loam, 0 to 2 percent slopes	2.96	3.0%		184	58	70	97	0.00	134
104A	Virgil silt loam, 0 to 2 percent slopes	2.20	2.2%		182	56	70	97	0.00	132
100A	Palms muck, 0 to 2 percent slopes	0.50	0.5%		161	51	0	0	0.00	118
172A	Hoopeston sandy loam, 0 to 2 percent slopes	0.10	0.1%		147	48	59	73	0.00	109
				Weighted Average	182.5	57.6	70.4	95.5	1.63	133.8

Table: Optimum Crop Productivity Ratings for Illinois Soil by K.R. Olson and J.M. Lang, Office of Research, ACES, University of Illinois at Champaign-Urbana. Version: 1/2/2012 Amended Table S2 B811

Crop yields and productivity indices for optimum management (B811) are maintained at the following NRES web site: http://soilproductivity.nres.illinois.edu/

Soils data provided by USDA and NRCS. Soils data provided by University of Illinois at Champaign-Urbana.

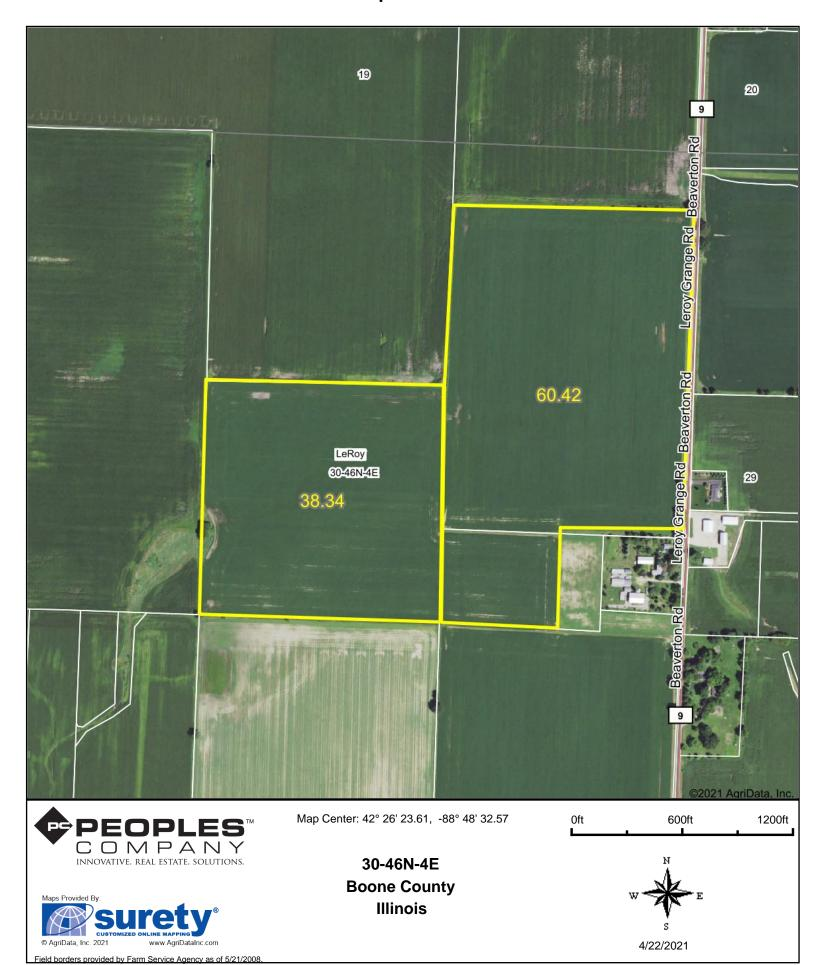
^{**} Indexes adjusted for slope and erosion according to Bulletin 811 Table S3

b Soils in the southern region were not rated for oats and are shown with a zero "0".

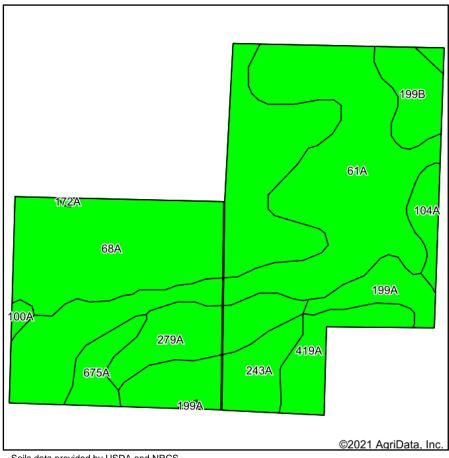
d Soils in the poorly drained group were not rated for alfalfa and are shown with a zero "0".

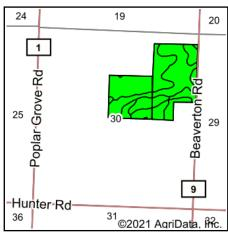
^{*}c: Using Capabilities Class Dominant Condition Aggregation Method

Aerial Map - Tillable Acres



Soils Map - Tillable Acres





State: Illinois County: **Boone** Location: 30-46N-4E Township: LeRoy Acres: 98.76 Date: 4/22/2021







Soils data provided by USDA and NRCS.

Area Sy	mbol: IL007, Soil Area Version:	14								
Code	Soil Description	Acres	Percent of field	II. State Productivity Index Legend	Corn Bu/A	Soybeans Bu/A	Wheat Bu/A	Oats Bu/A b	Alfalfa d hay, T/A	Crop productivity index for optimum management
61A	Atterberry silt loam, 0 to 2 percent slopes	34.11	34.5%		182	56	71	98	0.00	132
68A	Sable silty clay loam, 0 to 2 percent slopes	30.51	30.9%		192	63	74	99	0.00	143
243A	St. Charles silt loam, 0 to 2 percent slopes	7.98	8.1%		168	52	65	87	5.14	122
279A	Rozetta silt loam, 0 to 2 percent slopes	7.51	7.6%		164	51	65	84	5.27	120
419A	Flagg silt loam, 0 to 2 percent slopes	4.84	4.9%		162	52	63	83	5.02	119
**199B	Plano silt loam, 2 to 5 percent slopes	4.28	4.3%		**192	**59	**73	**102	**6.95	**141
199A	Plano silt loam, 0 to 2 percent slopes	3.87	3.9%		194	60	74	103	7.02	142
675A	Greenbush silt loam, 0 to 2 percent slopes	2.93	3.0%		184	58	70	97	0.00	134
104A	Virgil silt loam, 0 to 2 percent slopes	2.14	2.2%		182	56	70	97	0.00	132
100A	Palms muck, 0 to 2 percent slopes	0.49	0.5%		161	51	0	0	0.00	118
172A	Hoopeston sandy loam, 0 to 2 percent slopes	0.10	0.1%		147	48	59	73	0.00	109
				Weighted Average	182.4	57.6	70.4	95.4	1.64	133.8

Table: Optimum Crop Productivity Ratings for Illinois Soil by K.R. Olson and J.M. Lang, Office of Research, ACES, University of Illinois at Champaign-Urbana. Version: 1/2/2012 Amended Table S2 B811

Crop yields and productivity indices for optimum management (B811) are maintained at the following NRES web site: http://soilproductivity.nres.illinois.edu/

Soils data provided by USDA and NRCS. Soils data provided by University of Illinois at Champaign-Urbana.

^{**} Indexes adjusted for slope and erosion according to Bulletin 811 Table S3

b Soils in the southern region were not rated for oats and are shown with a zero "0".

d Soils in the poorly drained group were not rated for alfalfa and are shown with a zero "0".

^{*}c: Using Capabilities Class Dominant Condition Aggregation Method

ILLINOIS BOONE

Form: FSA-156EZ

USDA United States Department of Agriculture Farm Service Agency

FARM: 2023

Prepared: 4/22/21 4:16 PM

Crop Year: 2021

Abbreviated 156 Farm Record

DCP Crop Data

Tract 9164 Continued ...

Crop Name	Base Acres	CCC-505 CRP Reduction Acres	PLC Yield
Oats	1.37	0.00	60
Corn	23.07	0.00	124
Soybeans	13.89	0.00	44

TOTAL 38.33 0.00

NOTES

Tract Number : 9165

Description :

FSA Physical Location : ILLINOIS/BOONE
ANSI Physical Location : ILLINOIS/BOONE

BIA Unit Range Number :

HEL Status : NHEL: No agricultural commodity planted on undetermined fields

Wetland Status : Wetland determinations not complete

WL Violations : None

Owners : JUNE I JOHNSON TRUST, PAUL L JOHNSON TRUST

Other Producers : None

Recon ID : 17-007-2018-13

Tract Land Data									
Farm Land	Cropland	DCP Cropland	WBP	WRP	CRP	GRP	Sugarcane		
108.28	98.76	98.76	0.00	0.00	0.00	0.00	0.00		
State Conservation	Other	Effective DOD Occursors	D - - - - - -	MDI	E14/D	DCP Ag. Rel	Broken From		
State Conservation	Conservation	Effective DCP Cropland	Double Cropped	MPL	EWP	Activity	Native Sod		

DCP Crop Data							
Crop Name	Base Acres	CCC-505 CRP Reduction Acres	PLC Yield				
Oats	3.54	0.00	60				
Corn	59.43	0.00	124				
Soybeans	35.79	0.00	44				

TOTAL 98.76 0.00

NOTES

In accordance with Federal civil rights law and U.S. Department of Agriculture (USDA) civil rights regulations and policies, the USDA, its Agencies, offices, and employees, and institutions participating in or administering USDA programs are prohibited from discriminating based on race, color, national origin, religion, sex, gender identity (including gender expression), sexual orientation, disability, age, marital status, family/parental status, income derived from a public assistance program, political beliefs, or reprisal or retaliation for prior civil rights activity, in any program or activity conducted or funded by USDA (not all bases apply to all programs). Remedies and complaint filing deadlines vary by program or incident.

Persons with disabilities who require alternative means of communication for program information (e.g., Braille, large print, audiotape, American Sign Language, etc.) should contact the responsible Agency or USDA's TARGET Center at (202) 720-2600 (voice and TTY) or contact USDA through the Federal Relay Service at (800) 877-8339. Additionally, program information may be made available in languages other than English.

To file a program discrimination complaint, complete the USDA Program Discrimination Complaint Form, AD-3027, found online at http://www.ascr.usda.gov/complaint-filing-cust.html and at any USDA office or write a letter addressed to USDA and provide in the letter all of the information requested in the form. To request a copy of the complaint form, call (866) 632-9992. Submit your completed form or letter to USDA by: (1) mail: U.S. Department of Agriculture Office of the Assistant Secretary for Civil Rights 1400 Independence Avenue, SW Washington, D.C. 20250-9410; (2) fax: (202) 690-7442; or (3) e-mail: program.intake@usda.gov. USDA is an equal opportunity provider, employer, and lender.



Boone County, Illinois



Non-Cropland Cropland

Tract Boundary plss_a_il_WMAS

170 340 Feet 2021 Program Year Map Created October 19, 2020

Farm 2023 Tract **9165**

Wetland Determination Identifiers

Restricted Use

Limited Restrictions

Exempt from Conservation Compliance Provisions

Tract Cropland Total: 98.76 acres

United States Department of Agriculture (USDA) Farm Service Agency (FSA) maps are for FSA Program administration only. This map does not represent a legal survey or reflect actual ownership; rather it depicts the information provided directly from the producer and/or National Agricultural Imagery Program (NAIP) imagery. The producer accepts the data 'as is' and assumes all risks associated with its use. USDA-FSA assumes no responsibility for actual or consequential damage incurred as a result of any user's reliance on this data outside FSA Programs. Wetland identifiers do not represent the size, shape, or specific determination of the area. Refer to your original determination (CPA-026 and attached maps) for exact boundaries and determinations or contact USDA Natural Resources Conservation Service (NRCS).